ATTACHMENT 1A - REVISED STORMWATER MANAGEMENT LOT A MSBU SPRAY POND MAPS

Pond #	Name	Acres	MF	Sec	Twp	Rng	Method
	MSBU LOT A						
7405	Crystal Glen	5	TA				
7306	Crystal Creek E	2.2	TA				
7305	Crystal Creek B	1	TA				
7253	Heritage Place B	6	TA				
7491	Heritage Place 2B	3	TA				
7492	Heritage Place 2H	5.4	TA				
7252	Heritage Place A	3.62	TA				
6905	Peppermill 10A	2	TA				
6349	Peppermill 4B	18	TA				Boat
6838	Peppermill 9A	3.5	TA				
6783	Whisper Lakes 9D	0.9	TA				
6782	Whisper Lakes 9C	0.14	TA				
6658	Whisper Lakes 8B (2 Ponds)	0.51	TA				
6555	Whisper Lakes 7E	0.38	TA				
6428	Whisper Lakes 6D	0.37	TA				
6427	Whisper Lakes 6C	0.55	TA				
6623	Whisper Lakes 3D	0.19	TA				
6823	Whisper Lakes 3D	0.22	TA				
6822	Whisper Lakes 2C	0.23	TA				
7201	Whisper Lakes 1A	0.15	TA				
7202	Whisper Lakes 1B	0.25	TA				
6434	Whisper Lakes 5G	0.11	TA				
6435	Whisper Lakes 5J	1.17	TA				
6554	Whisper Lakes 7B	0.91	TA		and the		
6556	Whisper Lakes 7J	0.25	TA				
7578	Heritage Village	1.2	TA				
6362	Ginger Mill	8	TA				
7009	Peppermill 11A	3.5	TA				
6590	Hunter's Creek 145 191 B	0.1	TA				
6591	Hunter's Creek 145 191 C	0.2	TA				
6601	Hunter's Creek 145 3F	0.25	TA				
6598	Hunter's Creek 145 3B	0.3	TA				
6597	Hunter's Creek 145 3A	0.1	TA				
6599	Hunter's Creek 145 3D	0.18	TA				
6600	Hunter's Creek 145 3E	0.1	TA				
6592	Hunter's Creek 145 2B	0.1	TA				
6643	Hunter's Creek 150 1E	0.5	TA				
6973	Deerfield 2B 3A	7.13	TA				
6957	Deerfield 2B 4A	1.9	TA				
6950	Deerfield 2B 4A	1.7	TA				
6862	Deerfield 1D B	2.2	TA				
6860	Deerfield 1C B	1.03	TA				
6861	Deerfield 1D A	4.83	TA				
6859	Deerfield 1A A	0.6	TA				

Prepared by Imalecki 5/17/2018

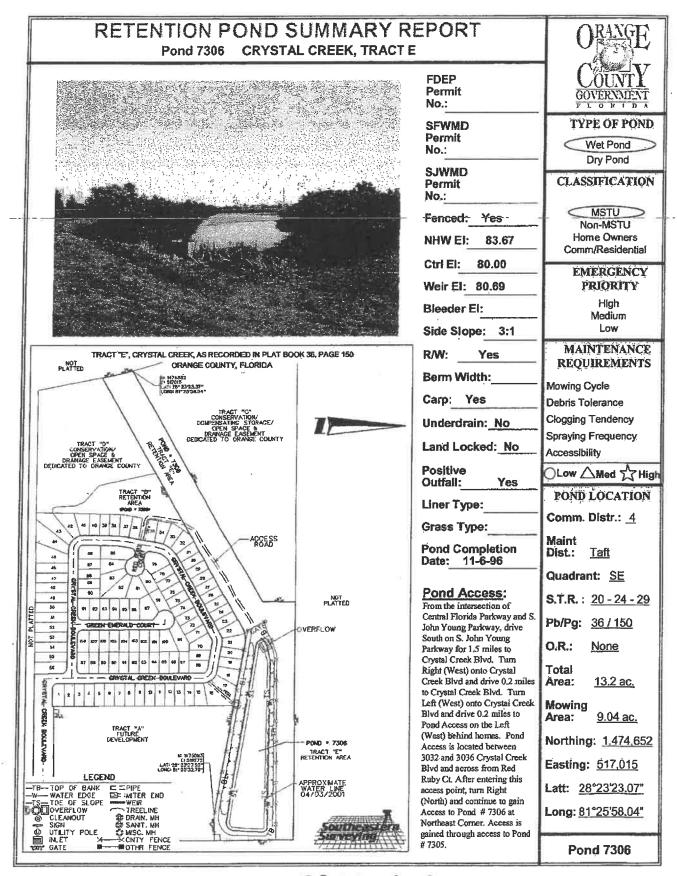
7126	Southchase 1A 5 1A	10.93	TA			
6884	Southchase 12A A	9.5	TA			-
7100	Southchase 1B 8 S-3	4.2	TA	r		Boat
7099	Southchase 1B 8 S4	0.2	TA			
7139	Southchase 1B 13 2 S10	1.2	TA			
7071	Southchase 1B 6 S2	10.5	TA			
7014	Southchase 1B 1&3	9.6	TA			
6940	Southchase 5A	6	TA			
6939	Southchase 4B	5.79	TA			
6938	Southchase 1D	5.34	TA			
6046	Meadow Woods Village 3 1	1.5	TA			
6463	Meadow Woods Village 4 1	0.84	TA		1.1	
6466	Meadow Woods Village 5 1	1.42	TA			
6465	Meadow Woods Village 4 3	2.1	TA			
6524	Meadow Woods Village 6 B	0.12	TA			
6523	Meadow Woods Village 6A	0.6	TA			
6564	Meadow Woods Village 7 1 7-1	9.2	TA			
6467	Meadow Woods Village 5 2	1	TA			
6690	Meadow Woods Village 8A	2.7	TA			
6881	Meadow Woods Village 10A	1.5	TA			
6882	Meadow Woods Village 10B	3.2	TA			
7493	Islebrook 2C	2.8	TA			
7234	Islebrook 1C	2.4	TA			
7216	Woodbridge @ Meadow Woods	6.5	TA			
7251	Green Pointe	9.5	TA			
7472	Willow Pond 1A	3	TA			
7473	Willow Pond 1C	3	TA			
7501	Willow Pond 2A	4	TA			
7057	Willowbrook 2A (Misty Creek)	2.35	TA			
6988	Forest Ridge A	2.5	TA			
6989	Forest Ridge B	0.5	TA			
6947	Spring Lake	2	TA			
7058	Willowbrook 2B (Misty Creek)	3.77	TA			
7168	Willowbrook 3A	0.75	TA			
7169	Willowbrook 3D	0.25	TA			
7531	Meadow Creek A	1.25	TA			
7532	Meadow Creek B	2.9	TA			
7533	Meadow Creek D	1.75	TA			
6299	Meadow Woods Village 2A	1.83	TA			
7813	Sawgrass 1A A	0.72	TA			
7892	Sawgrass	2.3	TA			
7893	Sawgrass	1.65	TA			
7894	Sawgrass	1.22	TA			
7815	Sawgrass 1A C	13.06	TA			
7819	Sawgrass 1A G	1.31	TA			
7816	Sawgrass 1A D	0.49	TA			

7818	Sawgrass 1A F	0.98	TA		Τ	
7817	Sawgrass 1A E	0.45	TA			
7814	Sawgrass 1A B	2.26	TA			
					1	
7094	Country Run 2B	1	AP			
6803	Country Run A	1.11	AP			
6542	Long Lake Villas	1.16	AP			
6812	Somerset @ Lakeville Oaks	0.32	AP			
7273	Rosetta Villas (Rose Point)	0.18	AP			
6214	Lakewood Forest	0.12	AP			
7505	Eden Woods	0.07	AP			
6068	Lake Gandy Estates	0.07	AP			
6654	Lake Gandy Cove	0.18	AP			
6246	Lake Bosse Oaks	0.22	AP			
6076	Shady Grove	0.29	AP			
6111	Magnolia Village	0.55	AP			
6560	Magnolia Lakes (Includes Ditch)	0.57	AP			
6551	Lakeside Woods	2.5	AP		11111	
6173	Citrus Cove 1A	1.2	AP			
6174	Citrus Cove 1B	0.99	AP			
7093	Holly Creek	0.34	ZW			
7911	Holly Creek Ph. 2	0.94	ZW			
7912	Holly Creek Ph. 2	0.1	ZW			
7503	Chester Hill Estates	2.5	ZW			
6123	Sloewood	0.32	ZW			
6899	Greater Country Estates	3.12	ZW			
7170	Kelly Park Hills South	0.49	ZW			
6730	Sweetwater Country Club	1.08	ZW			
6550	Majestic Oaks	0.34	ZW			
7204	Sunset View	1.13	AP			
7511	Wekiva Crossing	0.29	AP	-		
6201	Cinnamon Bay	0.37	wo			
6820	Pembrooke 1	1.67	wo		and the	
6821	Pembrooke 2	0.82	wo		Str. K.	
6878	Courtleigh Park F (5 Ponds)	10.55	wo		1. 191. 1	
6879	Courtleigh Park G	0.49	wo			
6531	Silver Woods 3A	0.47	wo			
6412	Silver Woods 1&2A	0.49	wo			
6677	Silver Woods 4&5A	0.13	wo		Sec. 1	
6781	North Bay	0.2	wo			
6773	North Bay 4A	0.07	wo			
6404	North Bay 1G	0.44	WO		1998	
6347	North Bay 1F	0.02	wo		1.1.2	
6346	North Bay 1E	0.17	wo		1000 C	

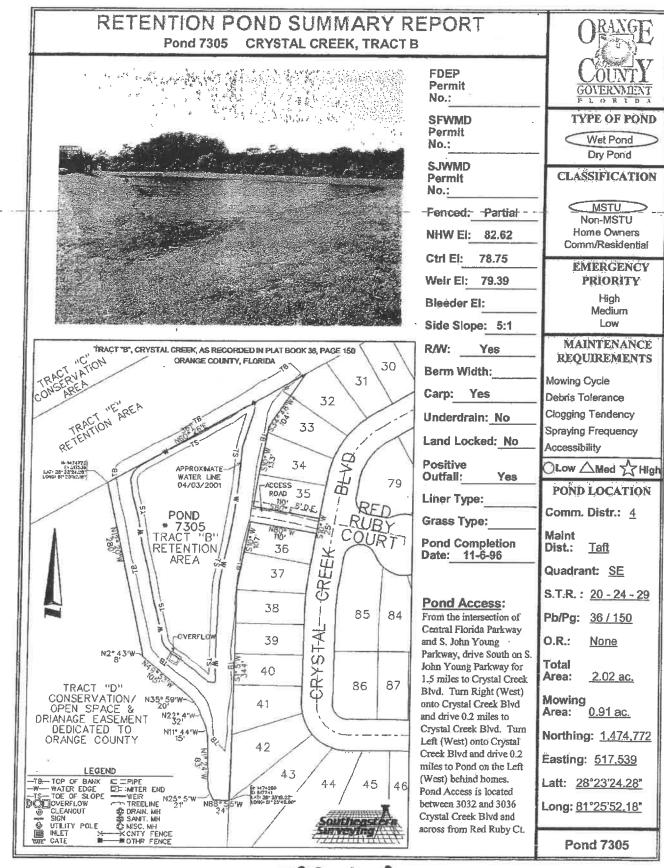
6345	North Bay 1D	0.1	WO	 and the second	
6344	North Bay 1C (2 Ponds)	0.4	wo		
6405	North Bay 1B	0.04	WO		
7268	Villas @ Bay Hill	0.92	wo		
6293	Orange Hill	0.2	wo		
6929	Bristol Park	2.7	wo		
7901	Diamond Cove	0.5	wo		
7900	Diamond Cove (2 Ponds)	2.95	WO		
7899	Emerald Forests	3.32	WO		
7255	Hideaway Cove	0.64	WO		
7688	Newbury Park	3.93	wo		
7733	Grand Pines	0.25	wo		
7903	Mabel Bridge	1.45	wo		
7904	Mabel Bridge	5	wo		
7878	Mabel Bridge	2.25	wo		
7909	Carrington	1.3	wo		
7887	Windermere Landings	3.56	wo		
7812	Preston Square	2.02	wo		
7906	Windermere Terrace	0.8	wo		
7905	Windermere Terrace	3.9	wo		
7726	Enclave @ Berkshire	7	wo		
7882	Lake Sawyer South	0.99	wo		
7809	Lake Sawyer South	1.92	wo	-	
7810	Lake Sawyer South	0.68	wo		
7880	Lake Sawyer South	0.72	wo		
7881	Lake Sawyer South	2.65	wo		
7811	Lake Sawyer South	0.89	wo		
7738	Lake Sawyer South	1.5	wo	 	1
7597	Providence 1	1.98	wo	 	
7598	Providence	1.03	wo	 -	
7599	Providence	2.16	wo	 	
7596	Providence	0.47	wo		1
7846	Summerport Village Center	0.92	wo		
7611	Summerport Village Center 8	0.01	wo		
7610	Summerport Village Center 7	0.99	wo		
7612	Summerport Village Center 9	3.55	wo	 	
7883	Summerport Village Center 8B	0.5	wo	 -	
7884	Summerport Village Center 8D	1.38	wo		
7885	Summerport Village Center 8D	1.50	wo	 -	
7675	Eden's Hammock	3.29	wo	 -	
7608	Summerport 3K	0.44	wo	 	
7608	Summerport	0.44	wo	 	
		0.81	wo	 	
7605	Summerport	2.73	wo	 	
7601	Summerport	1.7	wo	 	
7600	Summerport 1B Summerport 5S	1.14	wo	 	
7643					

	Total Acres	392.35			
6021	Dunbar Manor	0.1	WO		
6446	Anderson Manor	0.17	wo		
7312	Tilden Estates	0.25	WO		
6749	Siplin Road B	0.25	WO		
6737	Siplin Road A	0.42	wo		
6870	Banana Bay Estates	0.2	wo		
6962	Sunset Lakes A3 (2 Ponds)	5	wo	1000	
6960	Sunset Lakes A2 (Underdrain)	0.2	wo		
6963	Sunset Lakes A4 (2 Ponds)	1.47	wo		
6961	Sunset Lakes C1	0.2	wo		
6959	Sunset Lakes A1	0.3	wo		
7706	Tennyson Park	1.07	wo		1
7928	Stillwater Crossings	4.7	wo		1
7609	Summerport 4D	1.43	wo		
7603	Summerport 2D	0.68	wo		
7602	Summerport 1F	1.7	wo		
7642	Summerport 5N	2.13	wo		
7640	Summerport 5D	2.25	WO		T

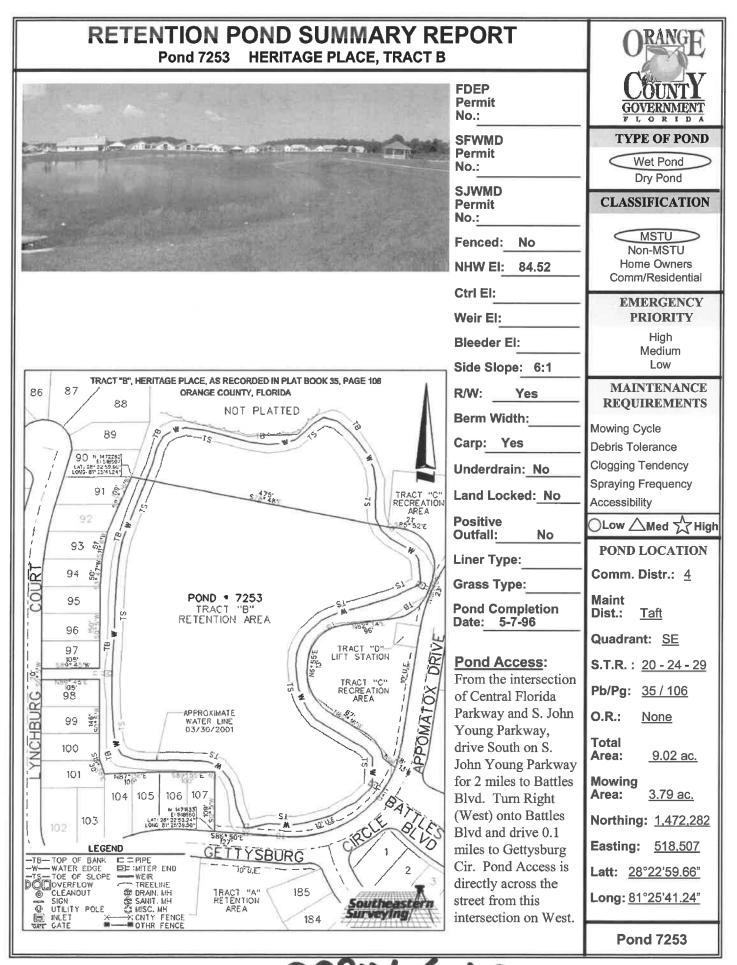




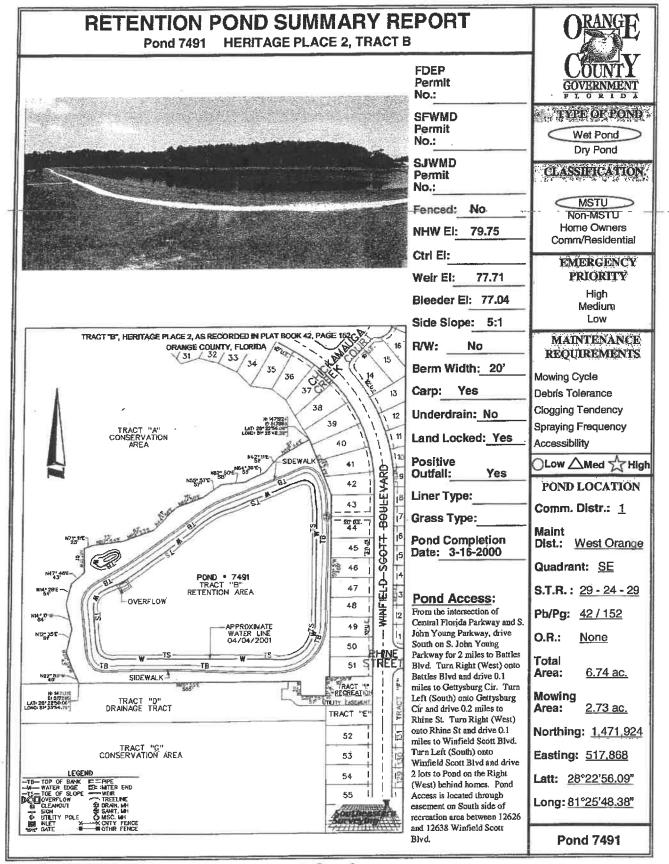
SPRAY 2.2 AC



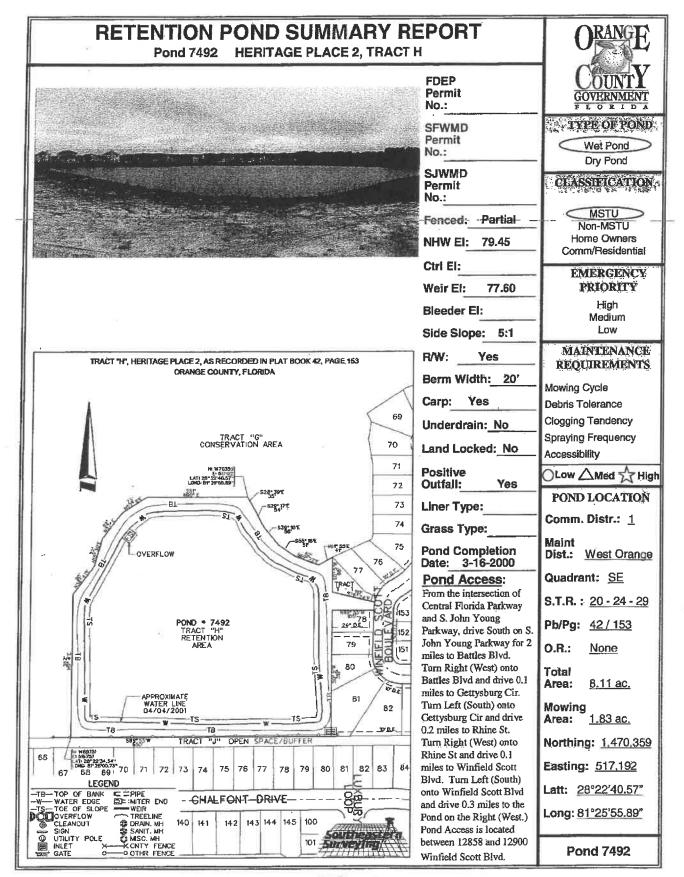
SPRAY 1 AC



RAY GAC.

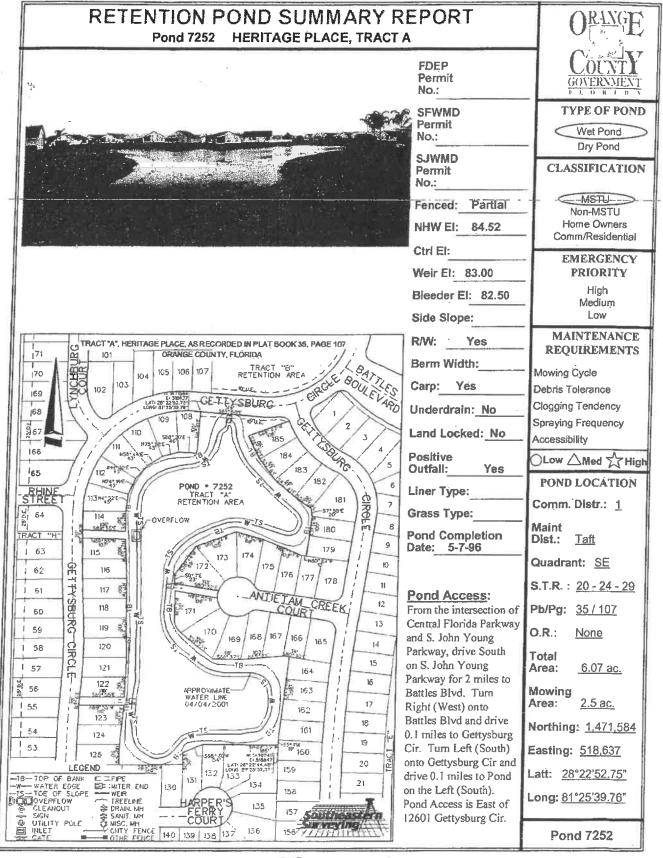


SPRAY 3 AC

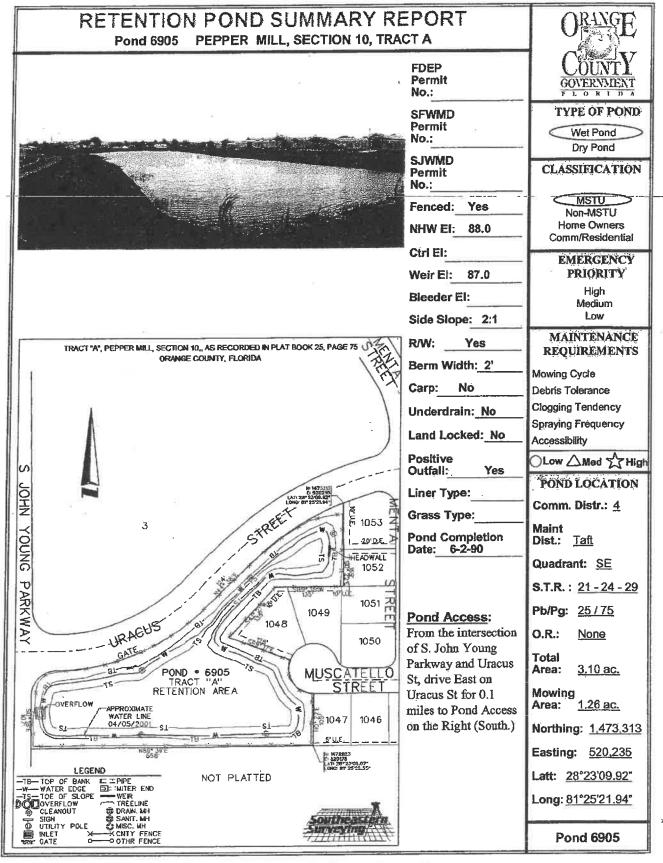


Orange County Roads and Drainage Division

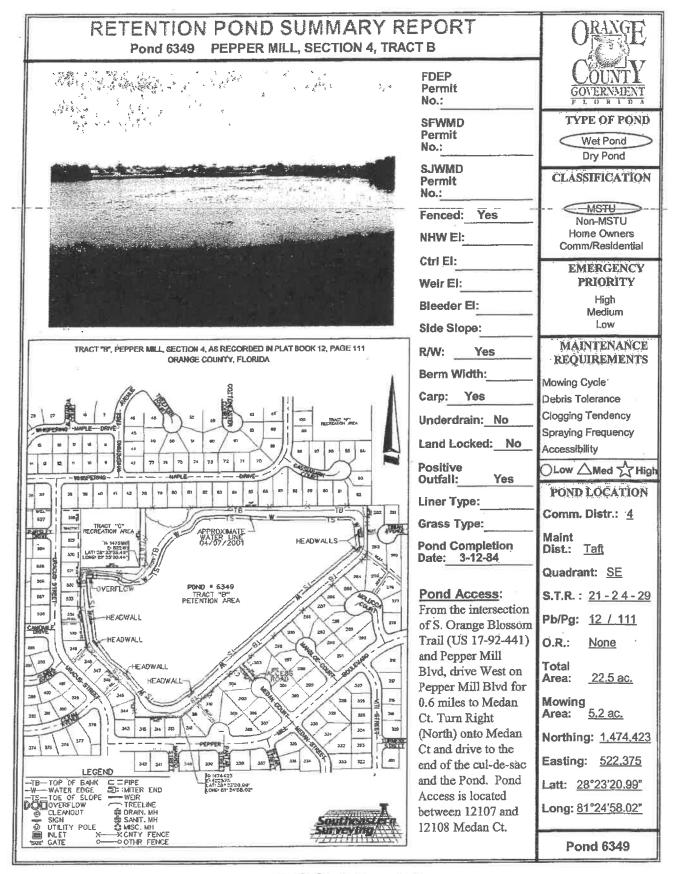
SPAY 5.4 AC



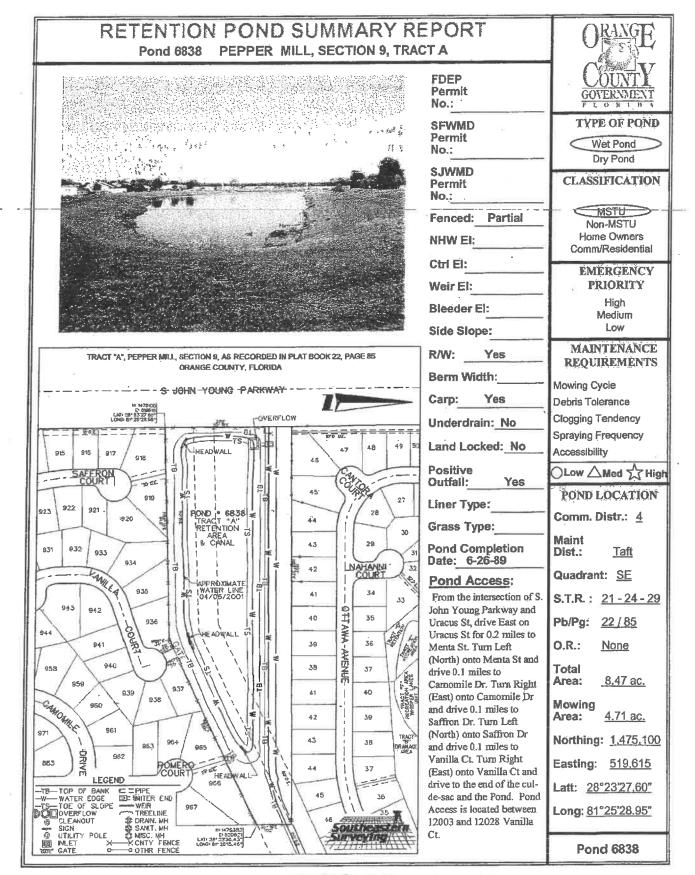
SPRAY 3.62 AC



SPRAY 2 AC




SPRAY 18 AC

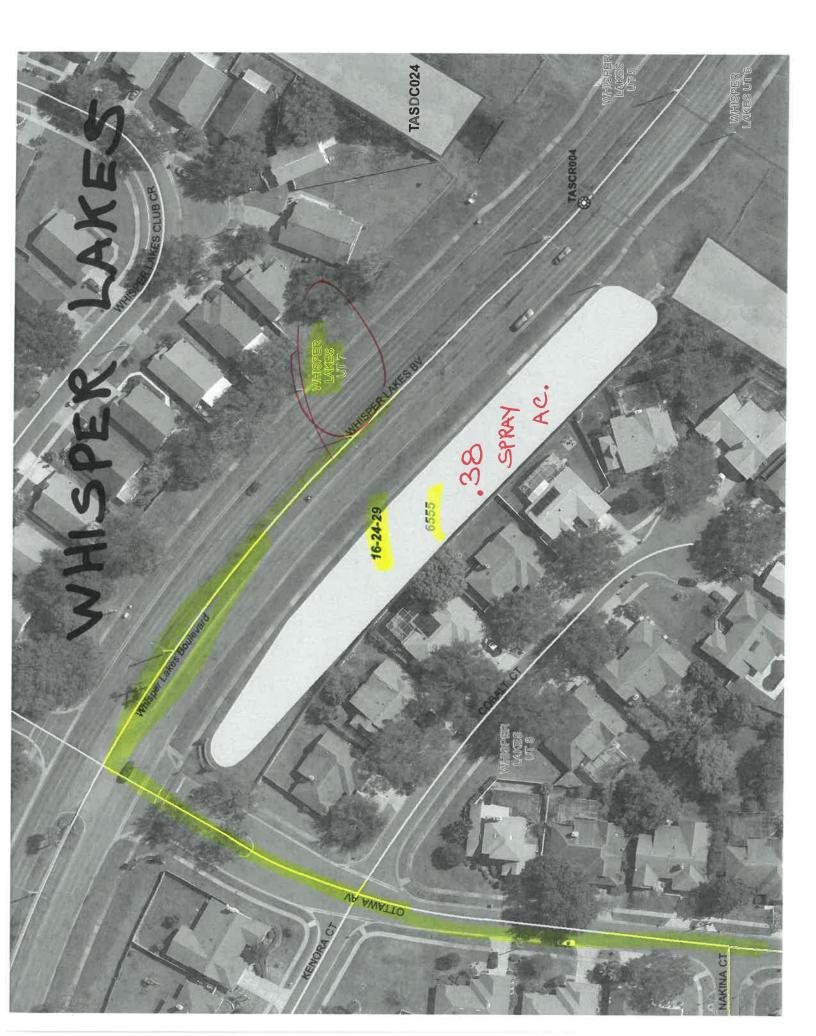



1. 20

SPRAY 3.5AC























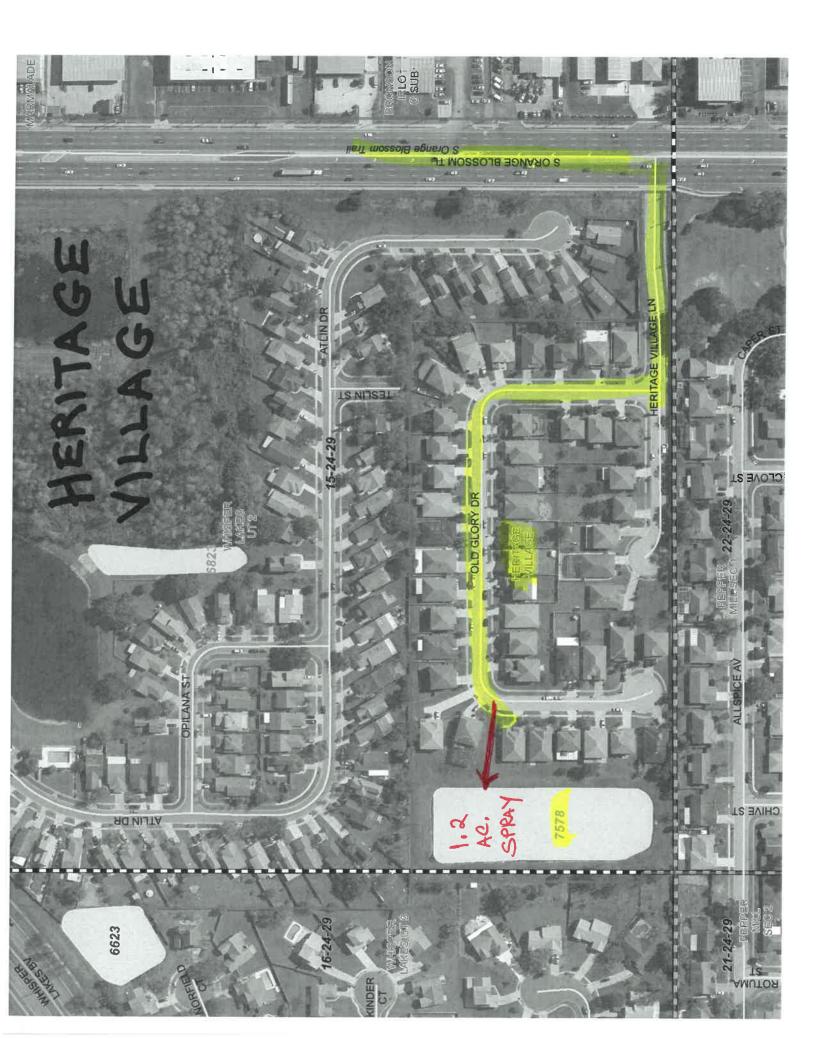


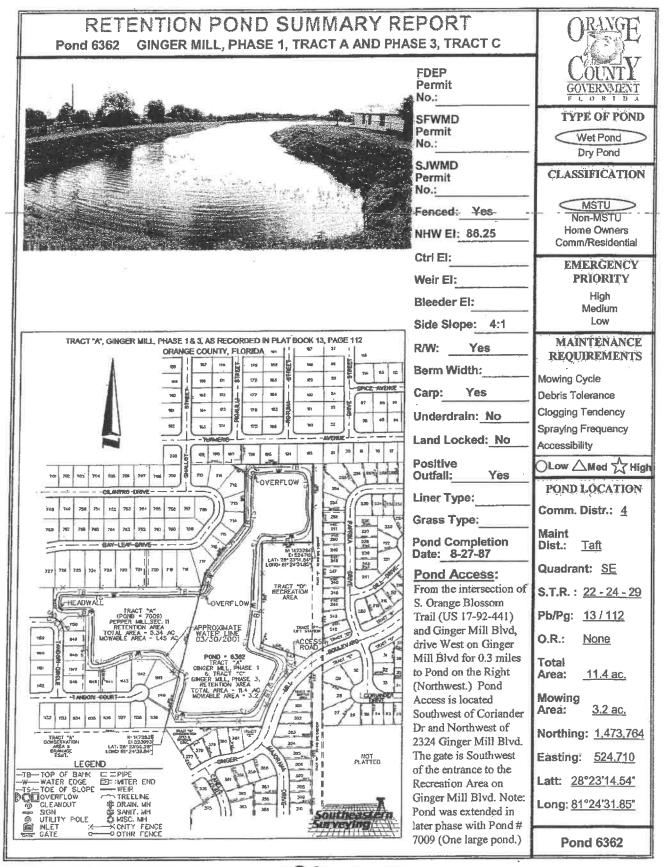




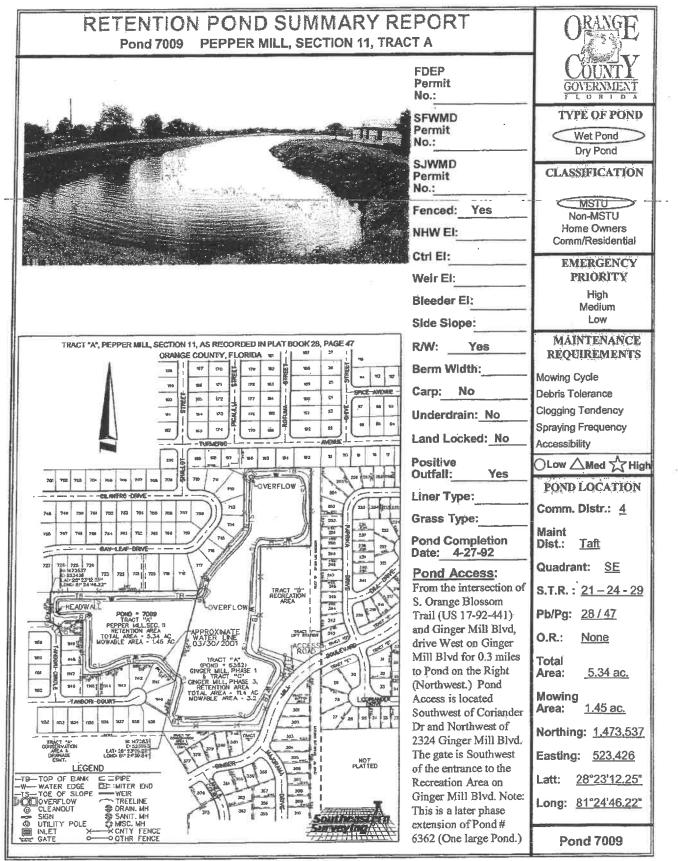




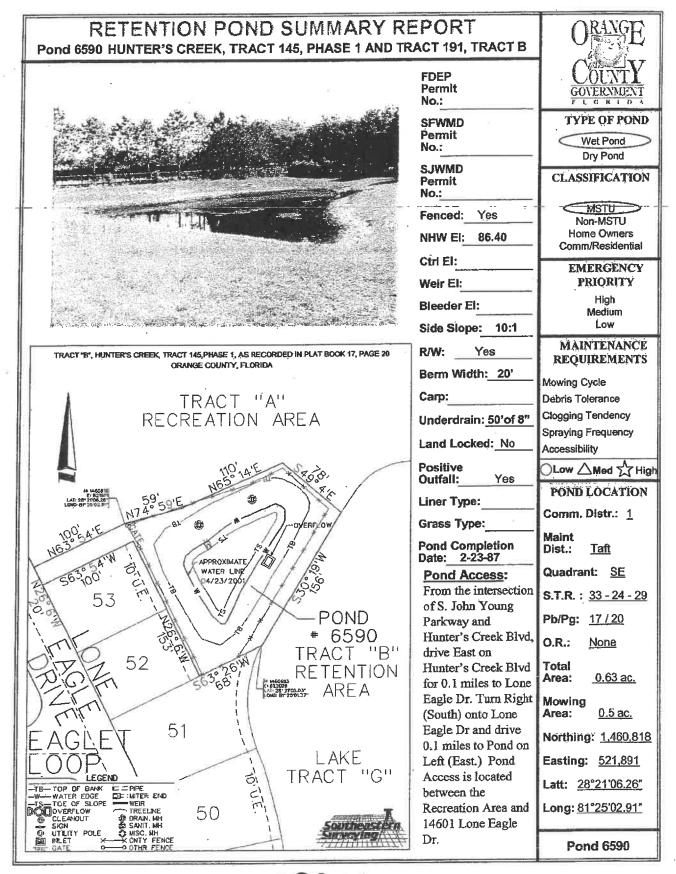




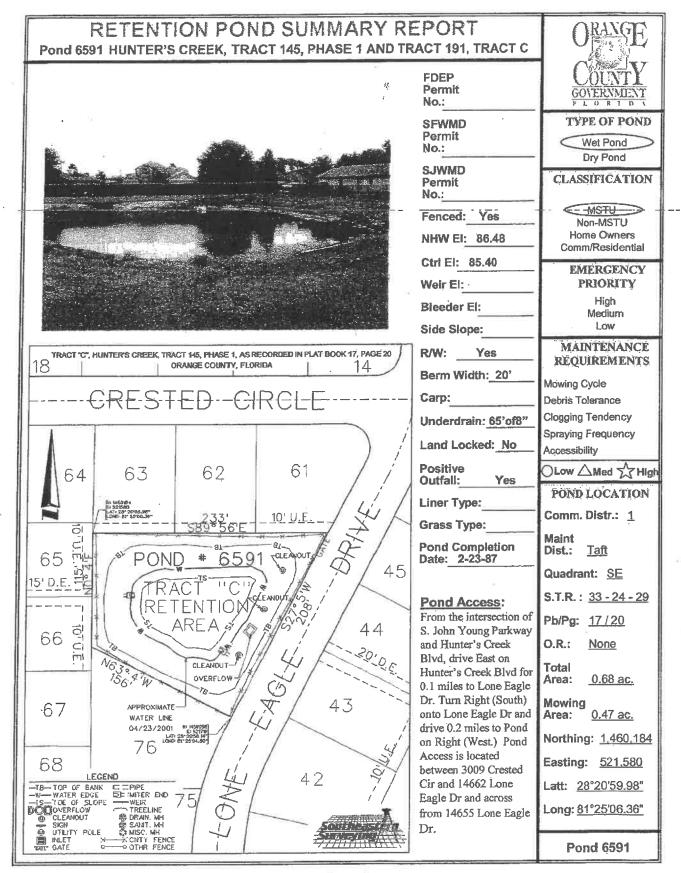
SPRAY 8 A



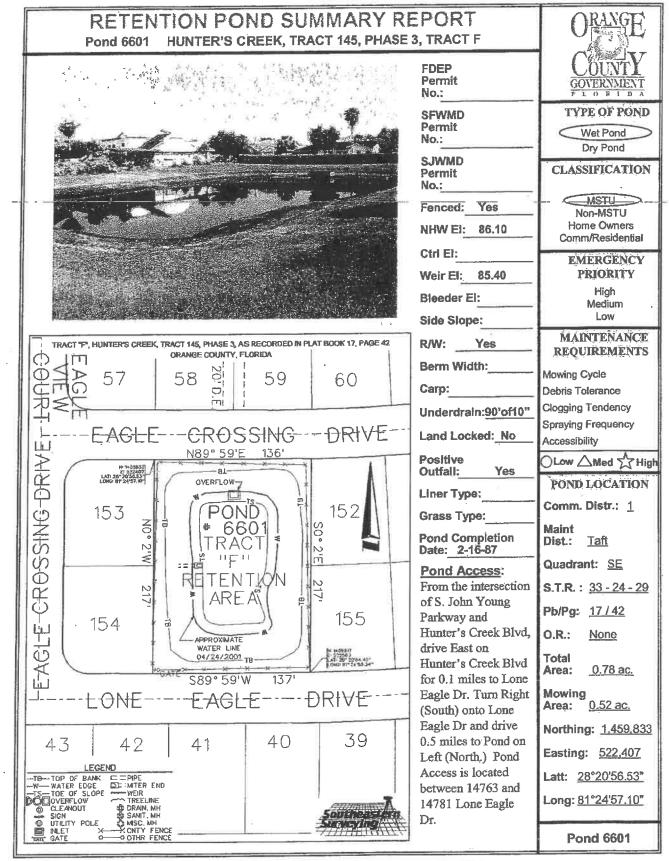
SPRAY 3.5 AC



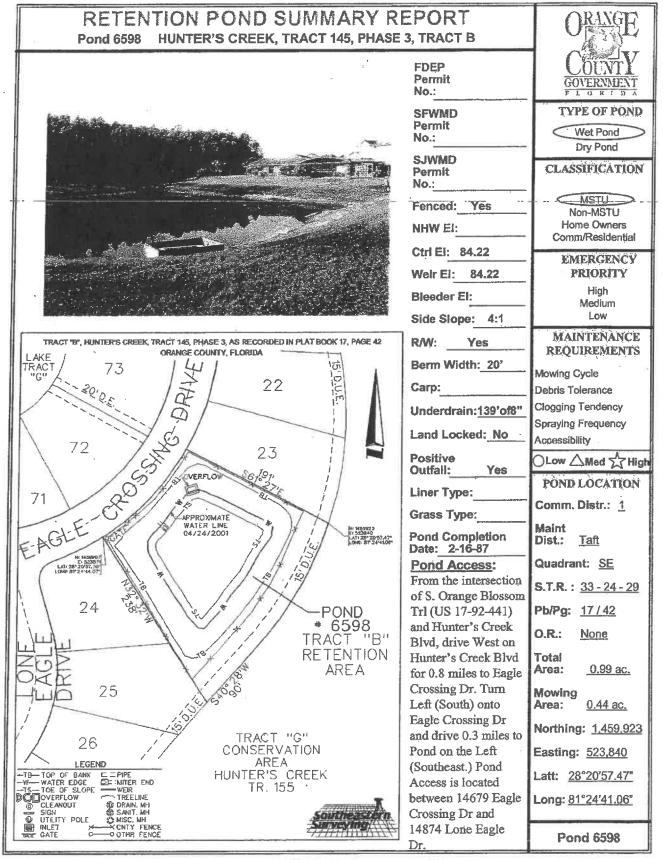
SPRAY O.I AC



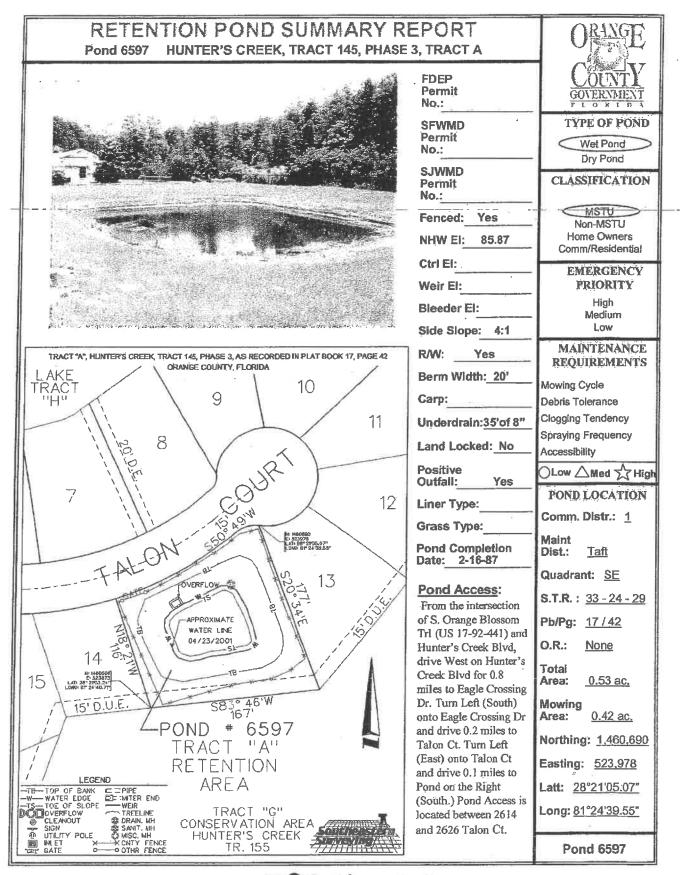
SPRAY 0.2 AC



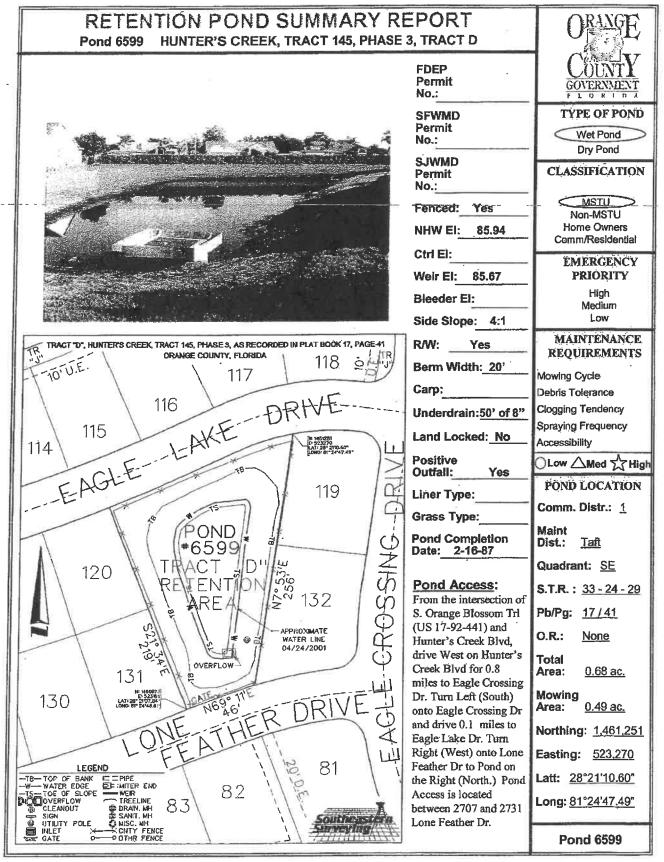
Division SPRAY 0.25 AC



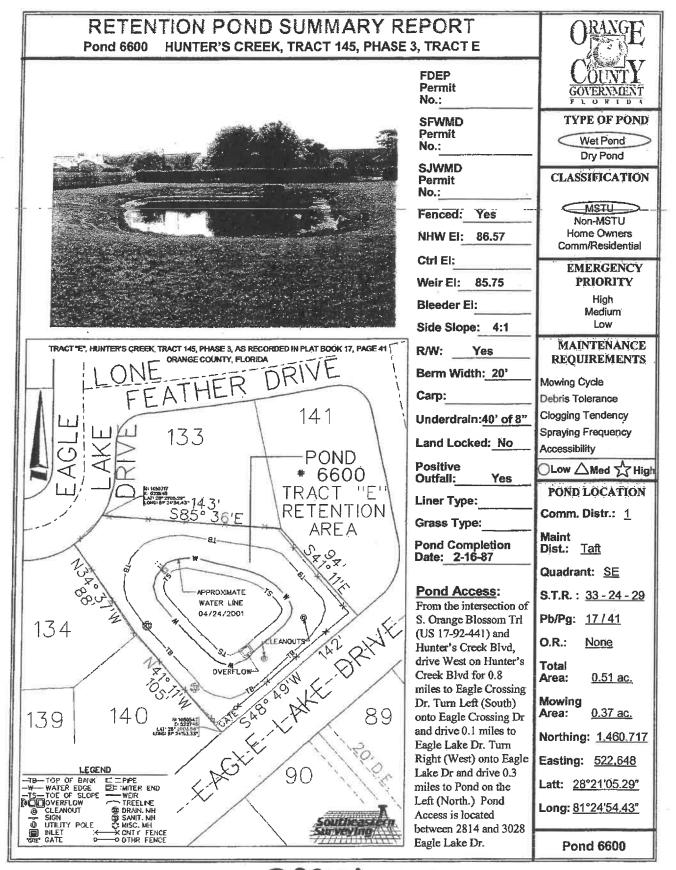
SPRAY O. SAC



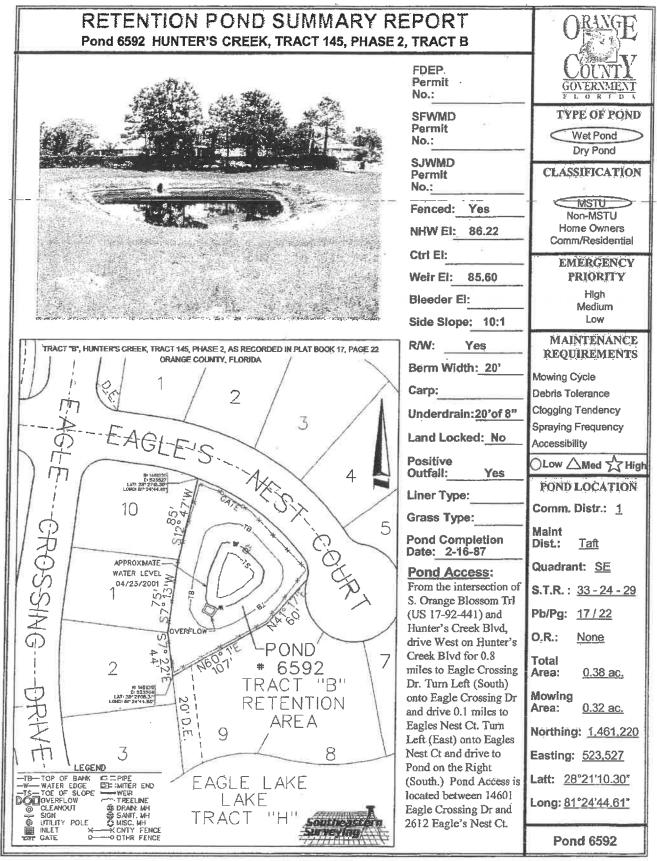
SPRAY O.I AC



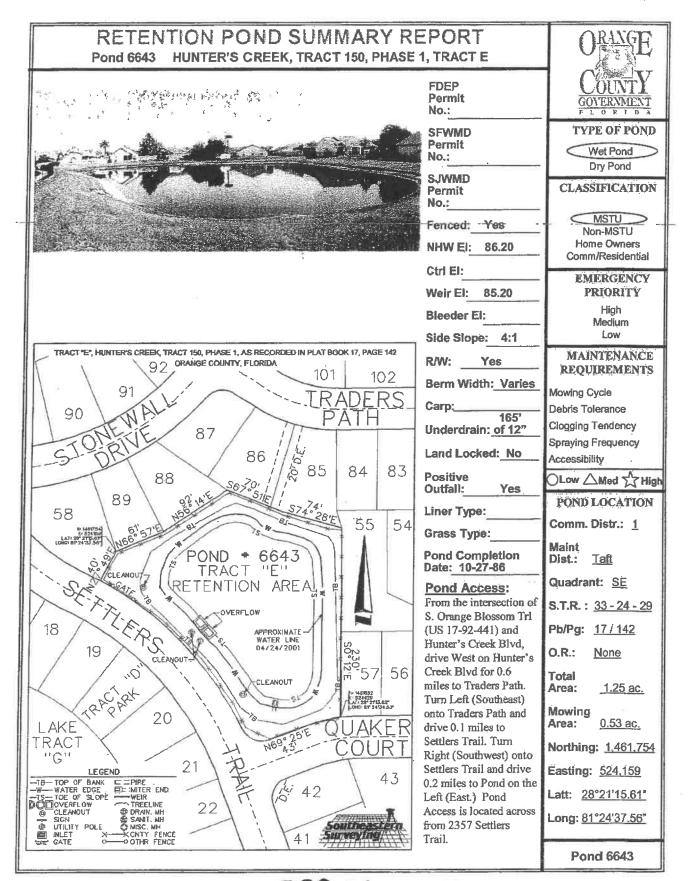
SPRAY 0.18 AC



SPRAY O.IAC

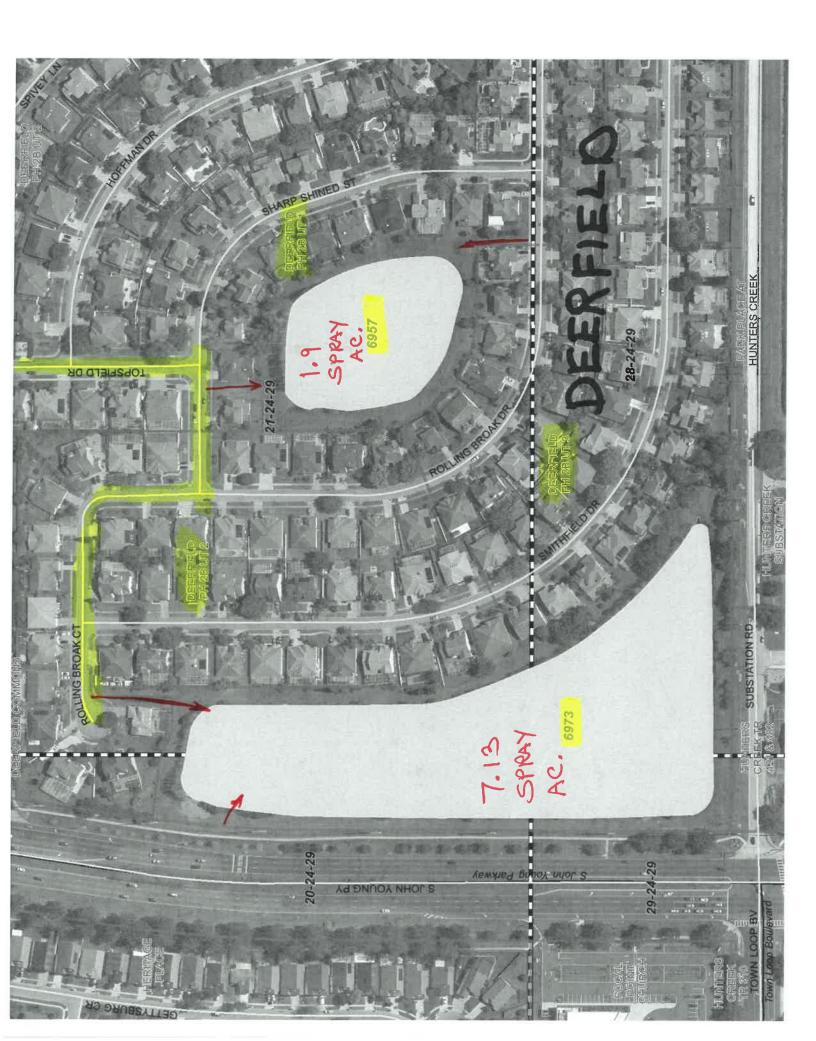


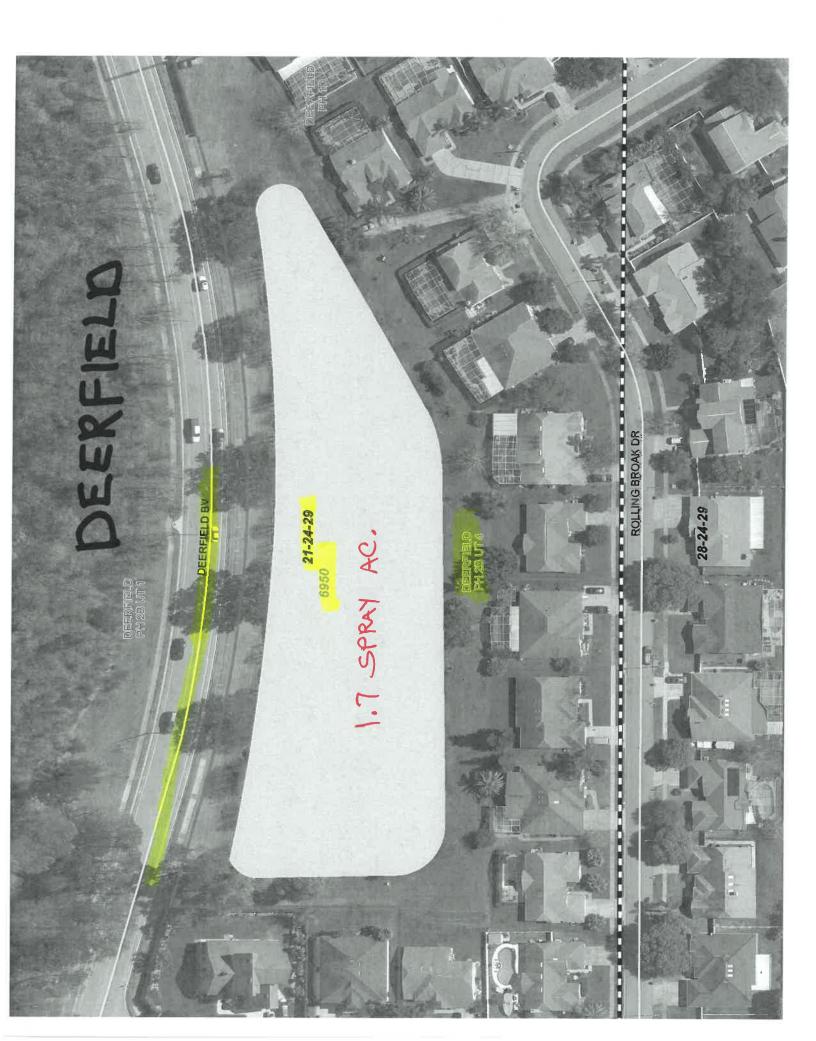
SPRAY O.1 AC

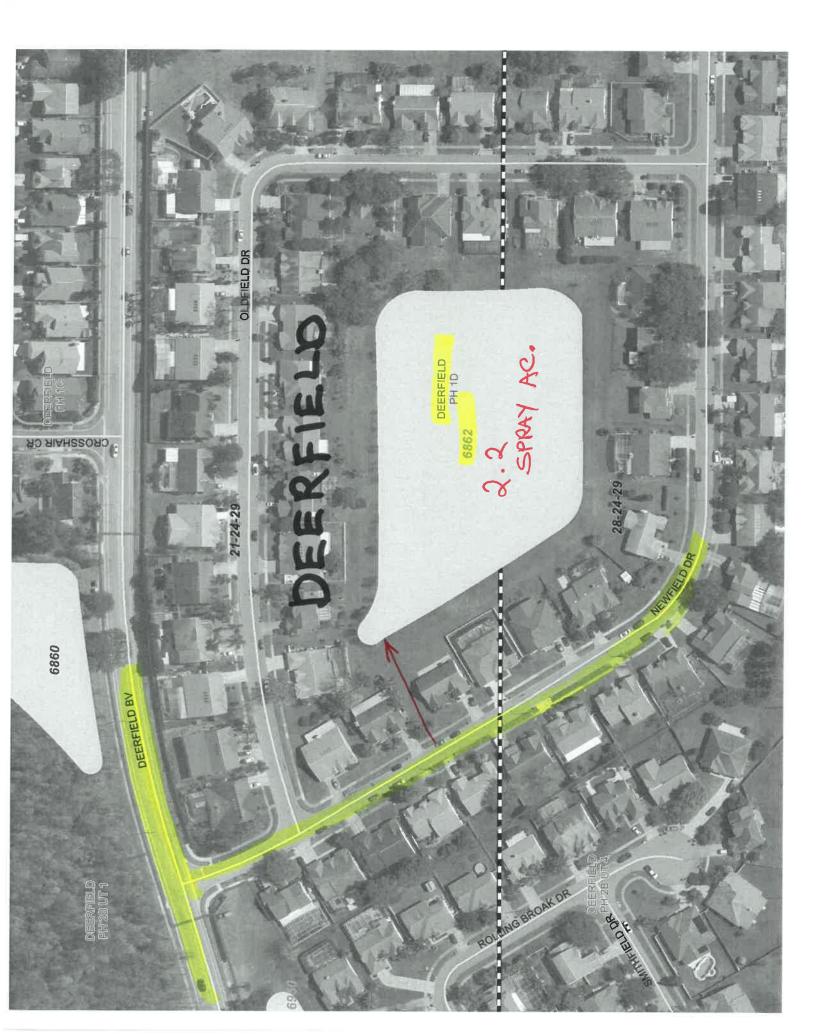



1

SPRAY 0.5 AC

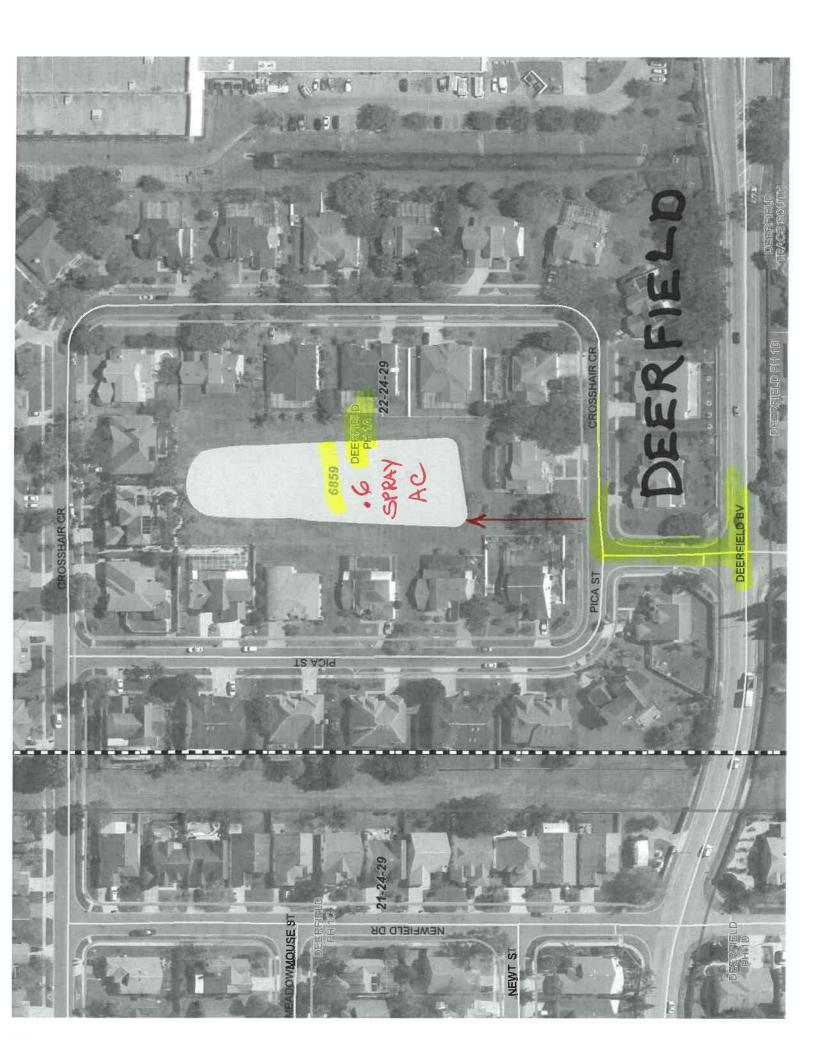


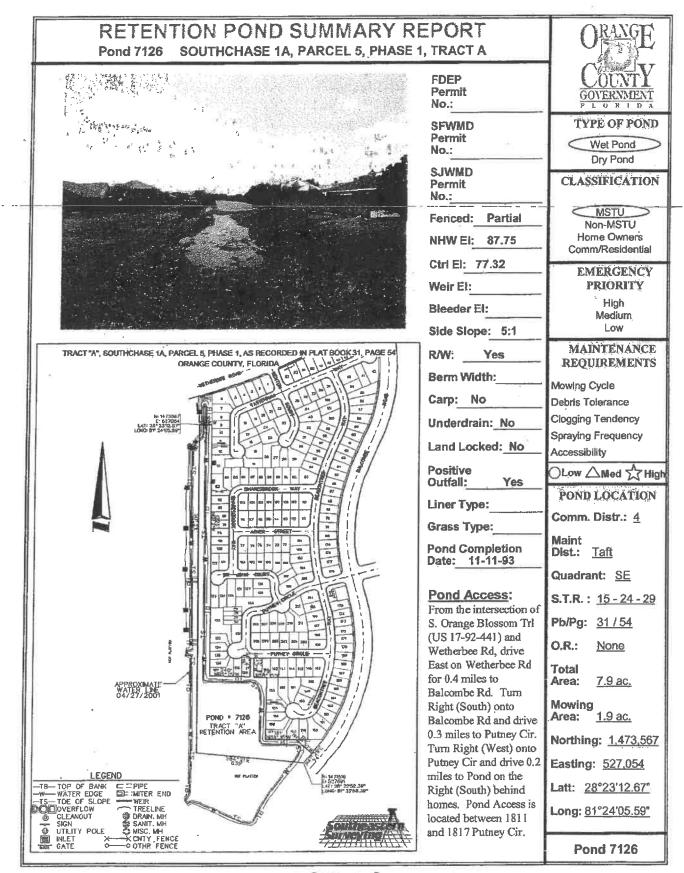




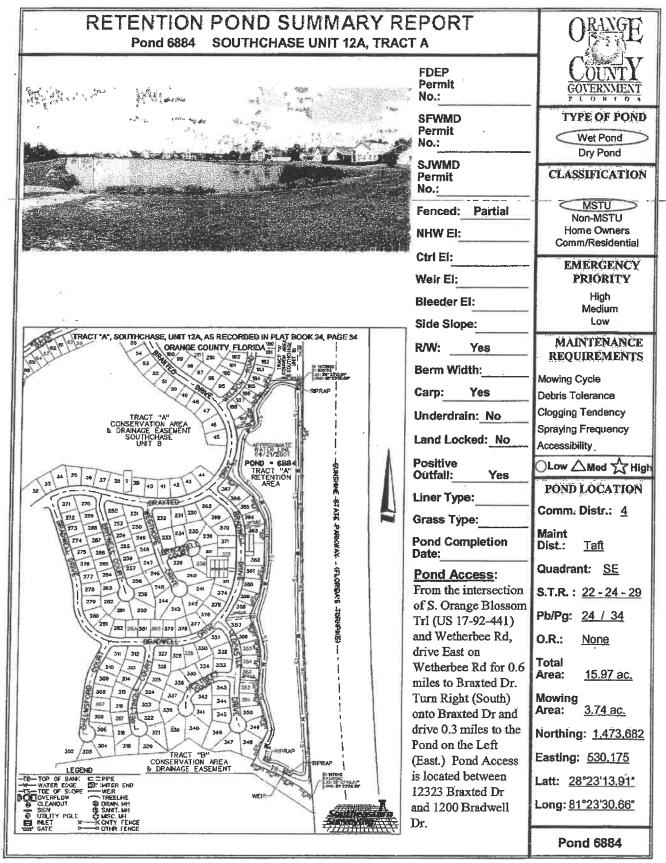




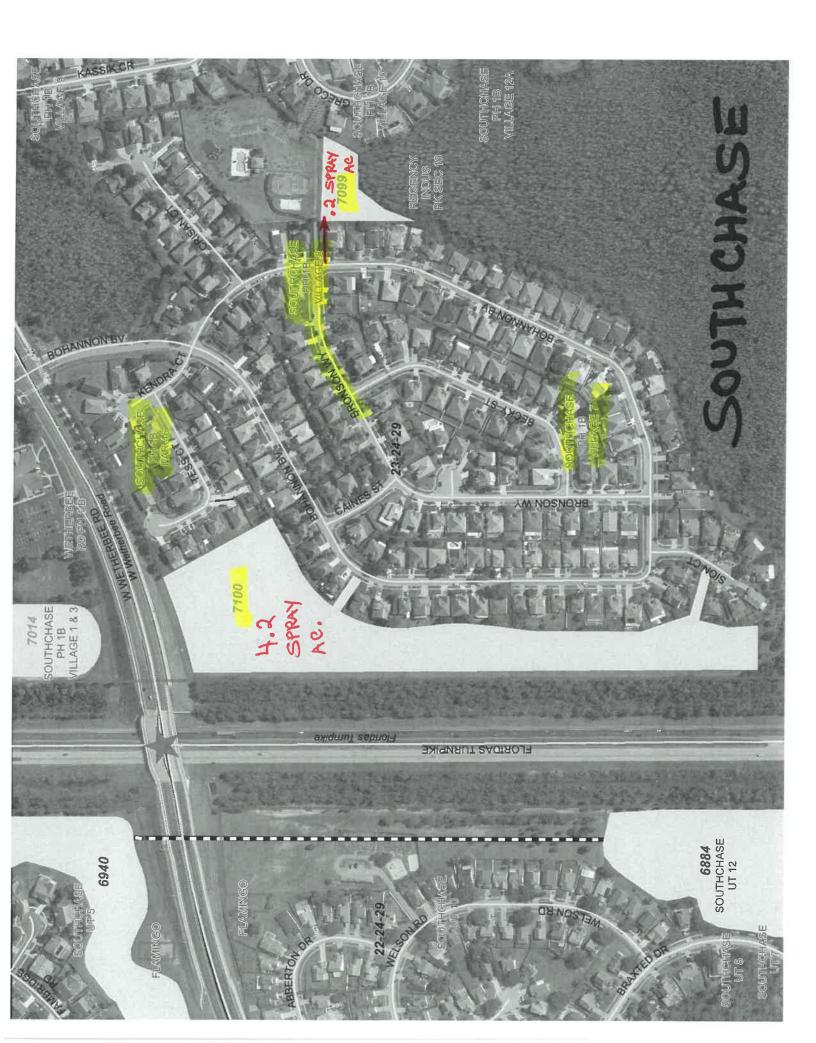





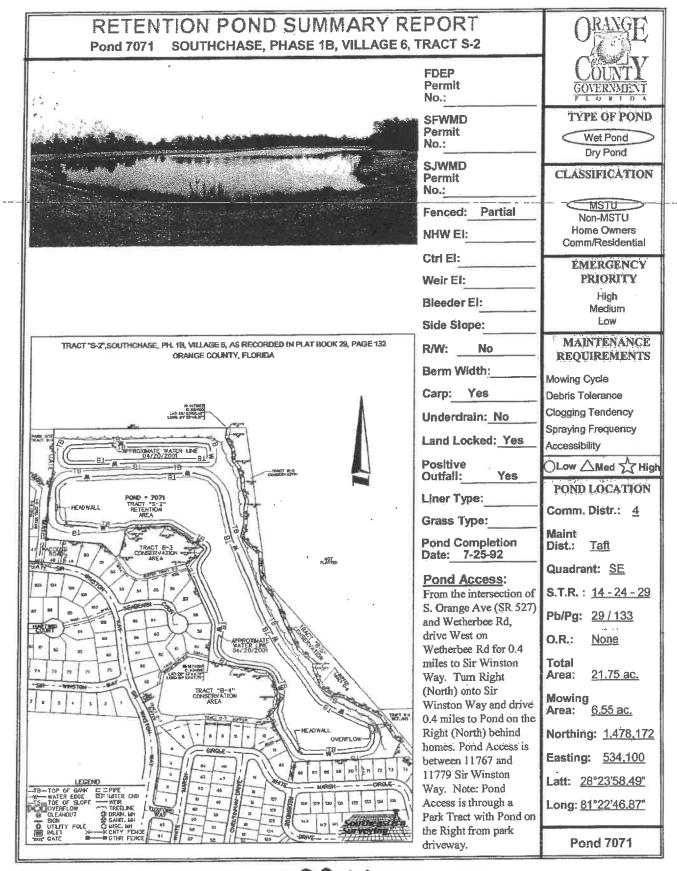
SPRAY 10.93 AC



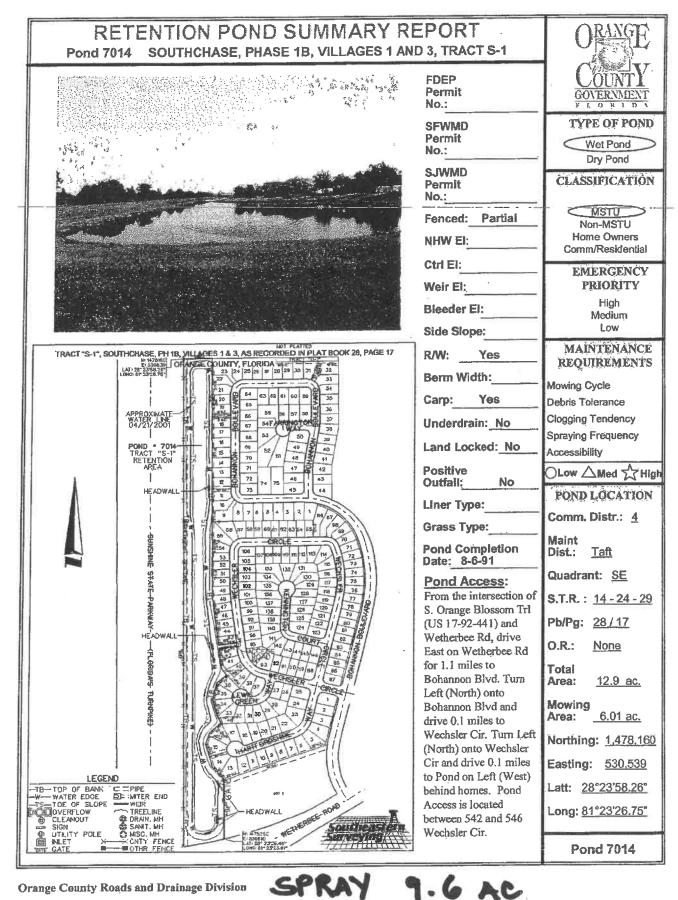
SPRAY 9.5 AC



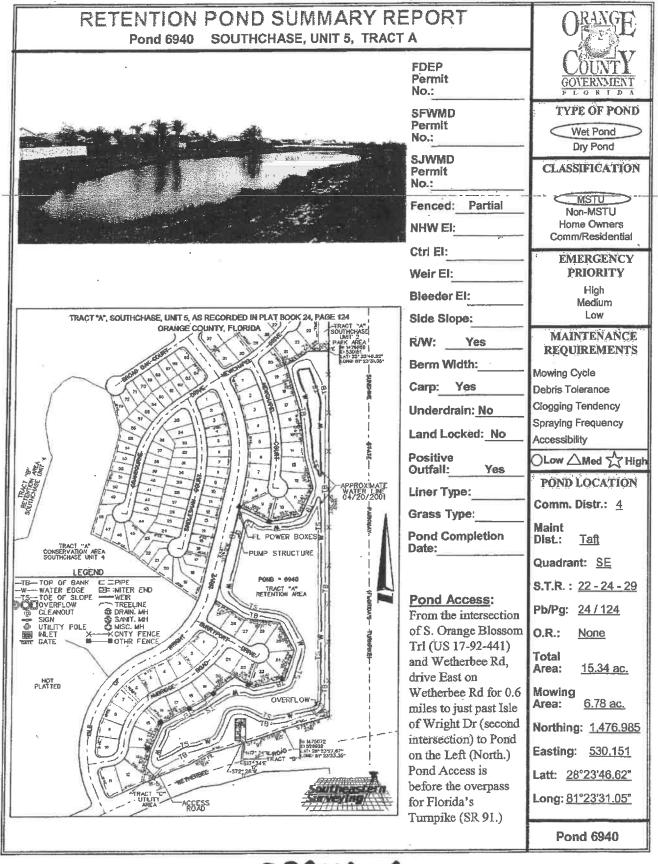




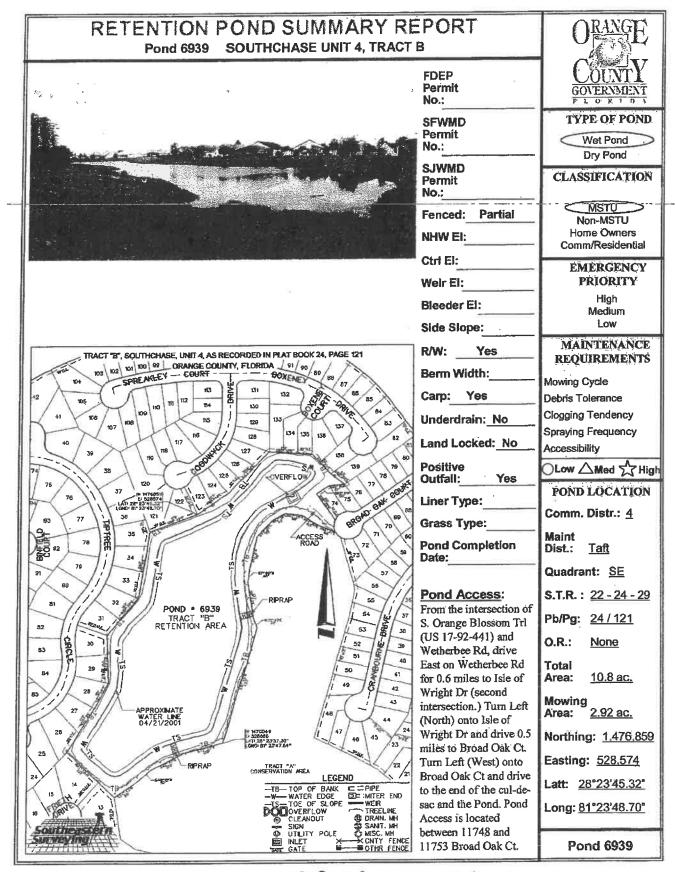
SPRAY 10.5 AC



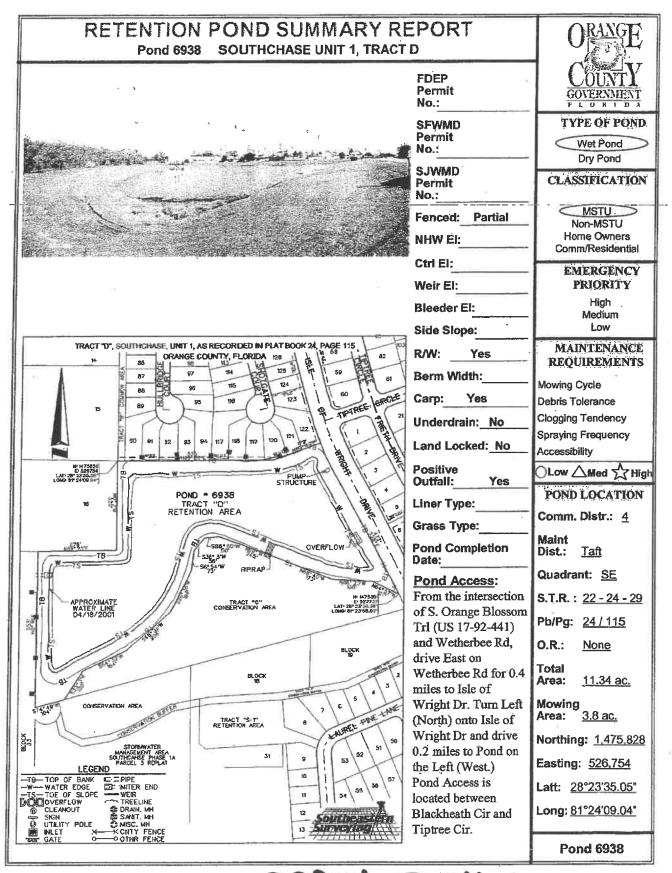
SPRAY



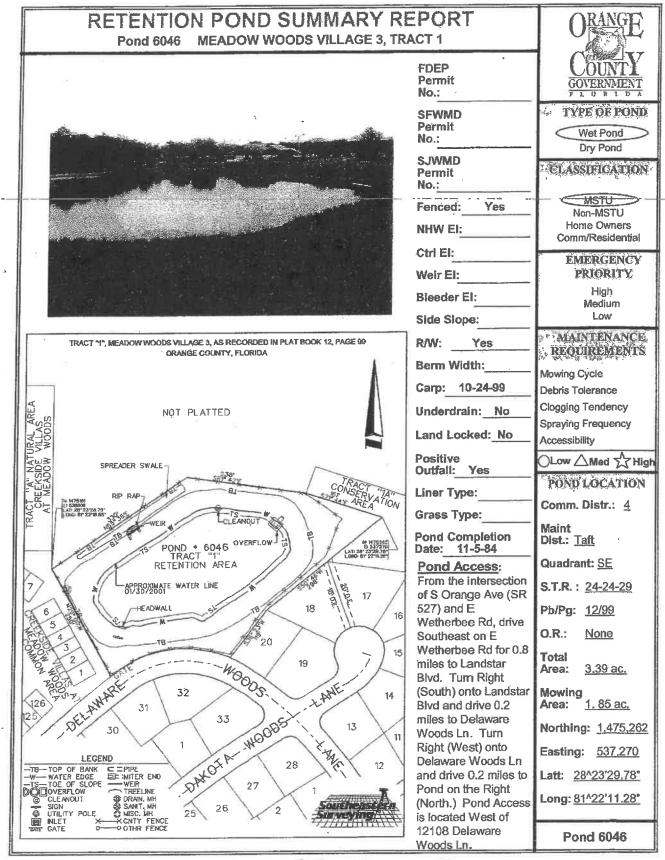
SPRAY G AC



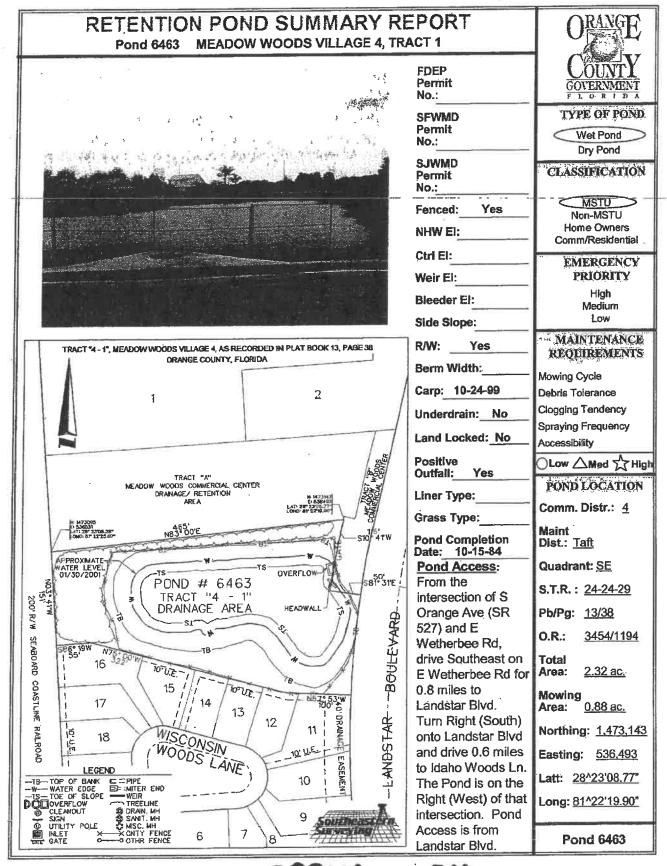
SPRAY 5.79 AC



SPRAY 5.34 AC

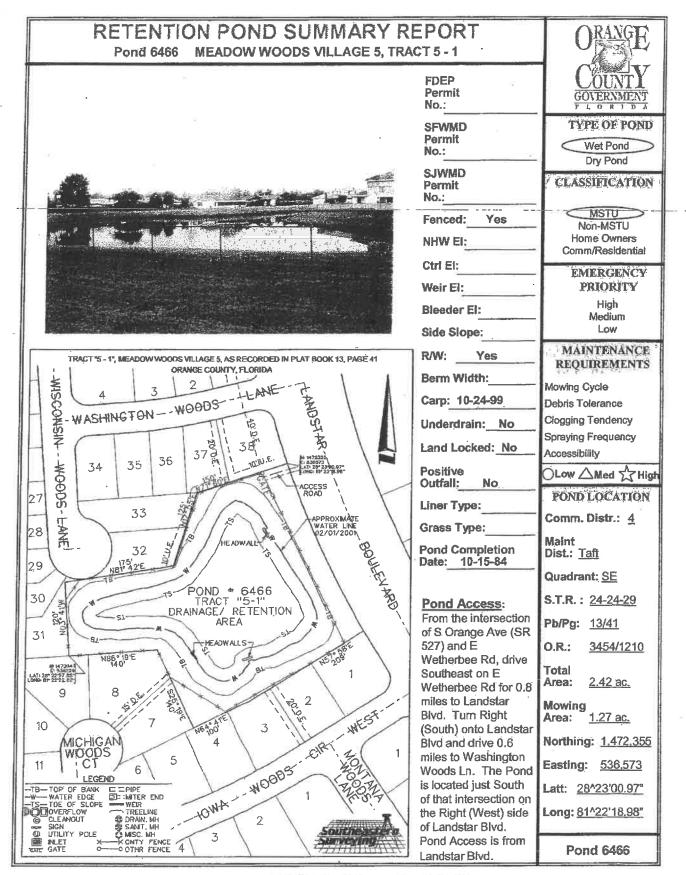


SPRAY 1.5 AC

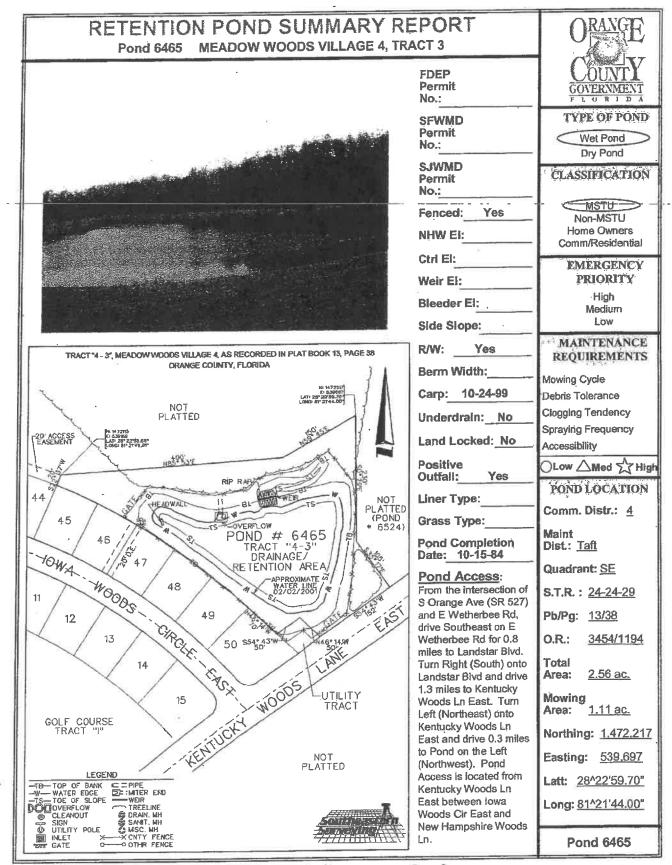


SPRAY 0.84

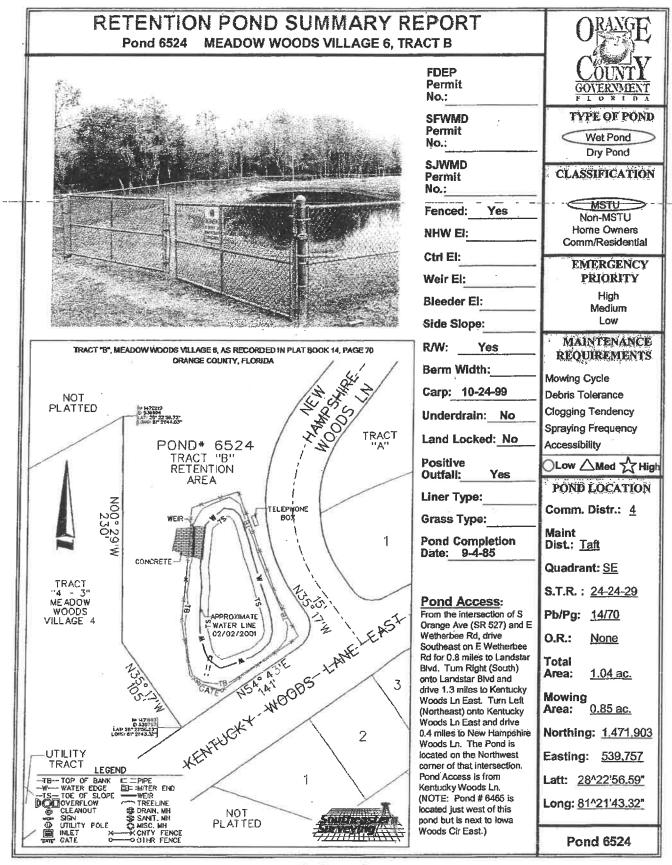
AC



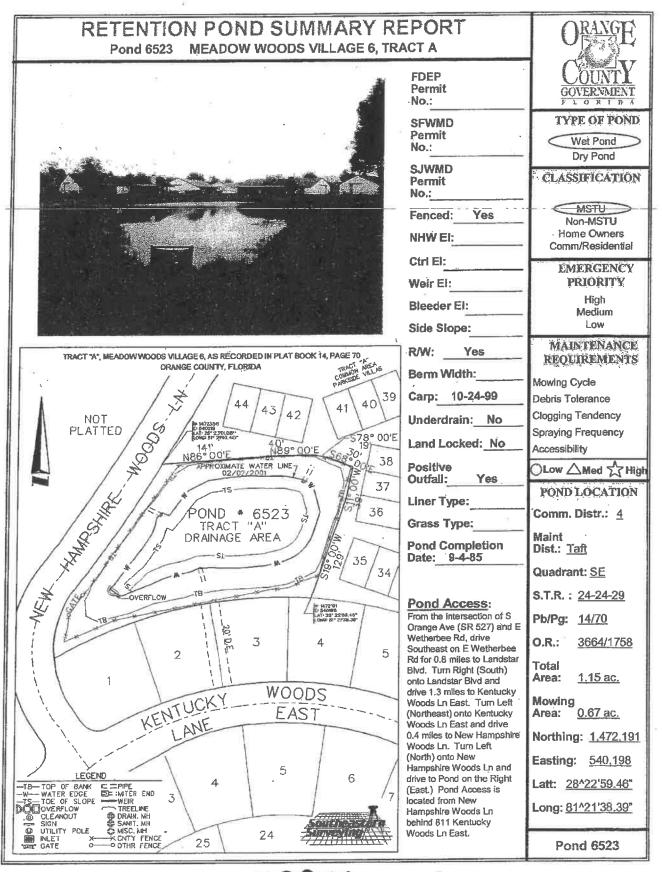
SPRAY 1.42 AC



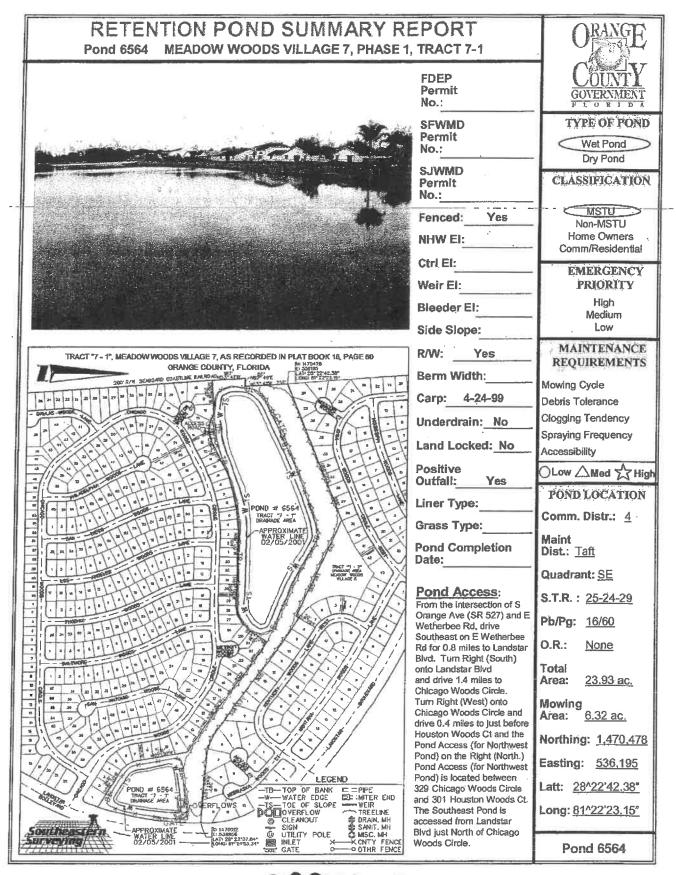
SPRAY 2.1 AC



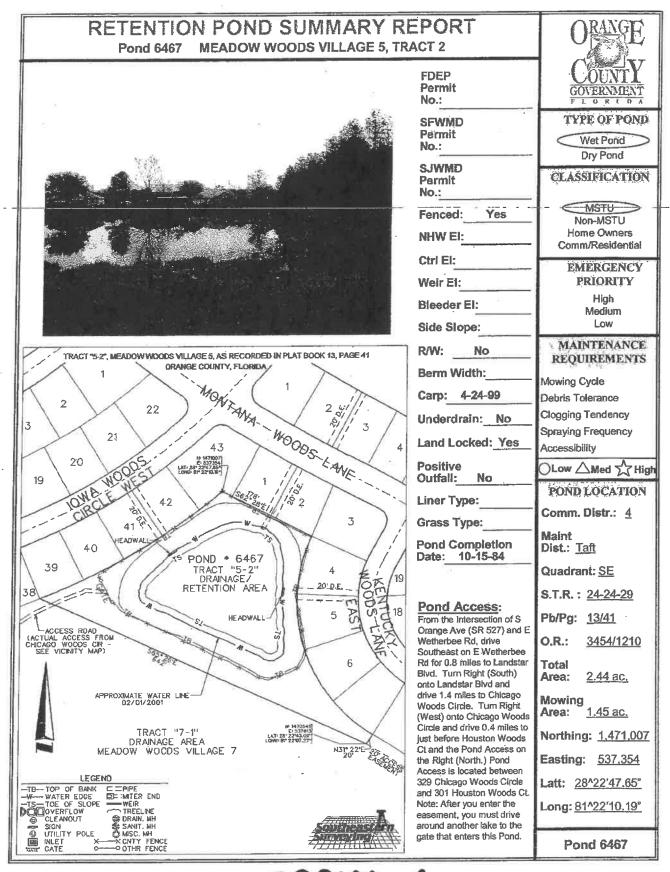
SPRAY 0.12 AC



SPRAY O.G AC

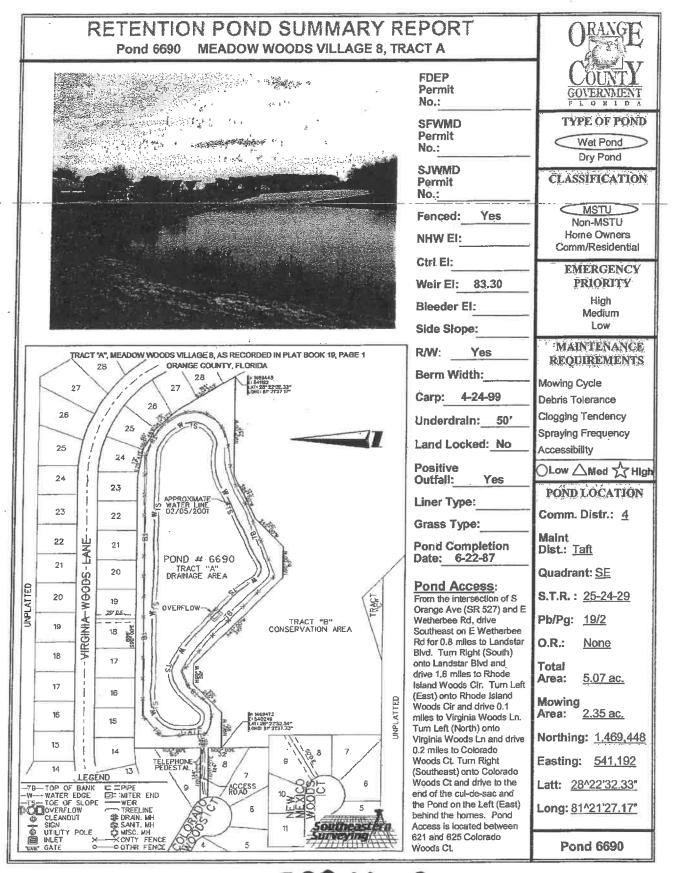


SPRAY 9.2 AC



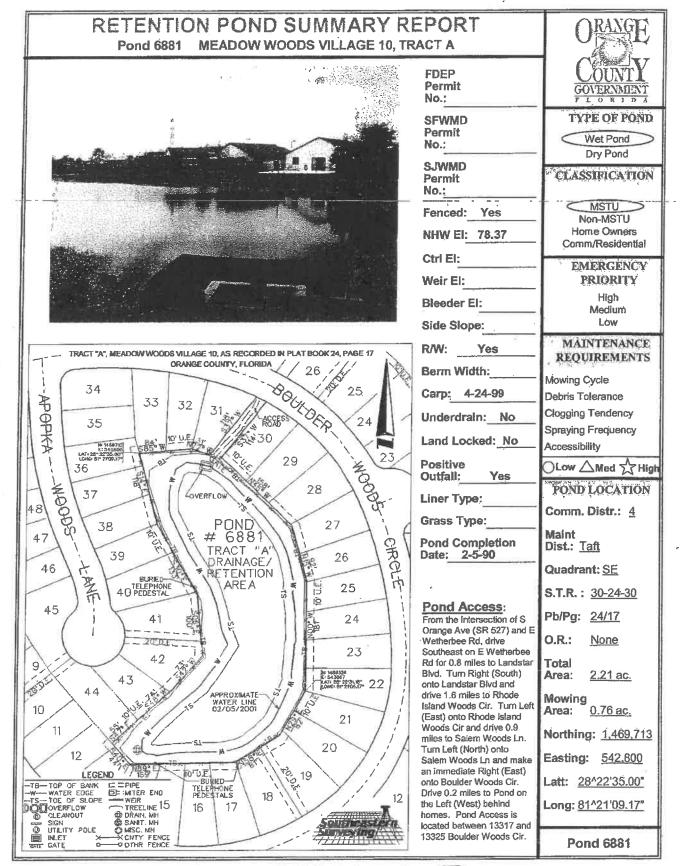
SPRAY

AC

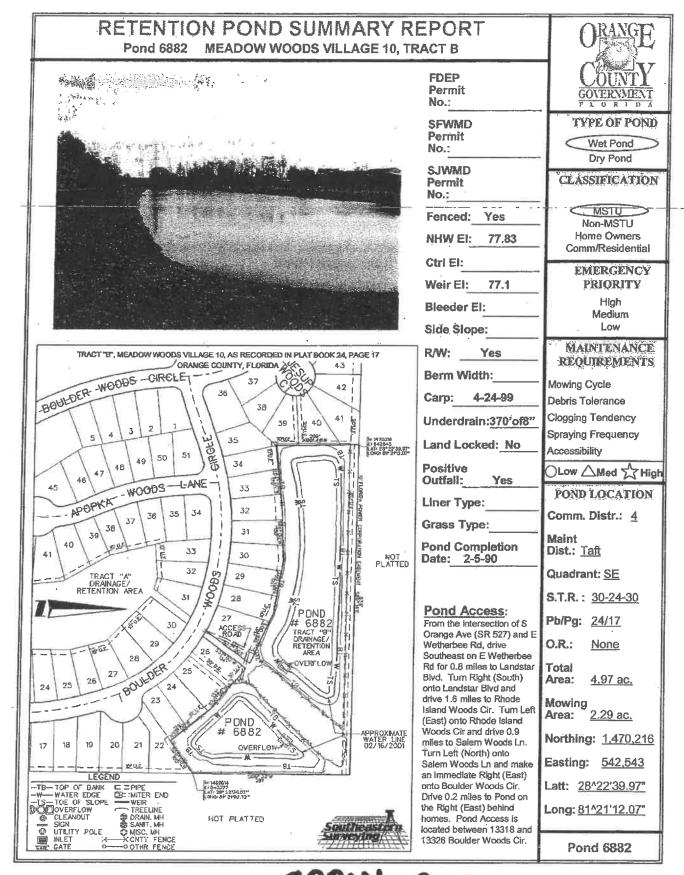


SPRAY

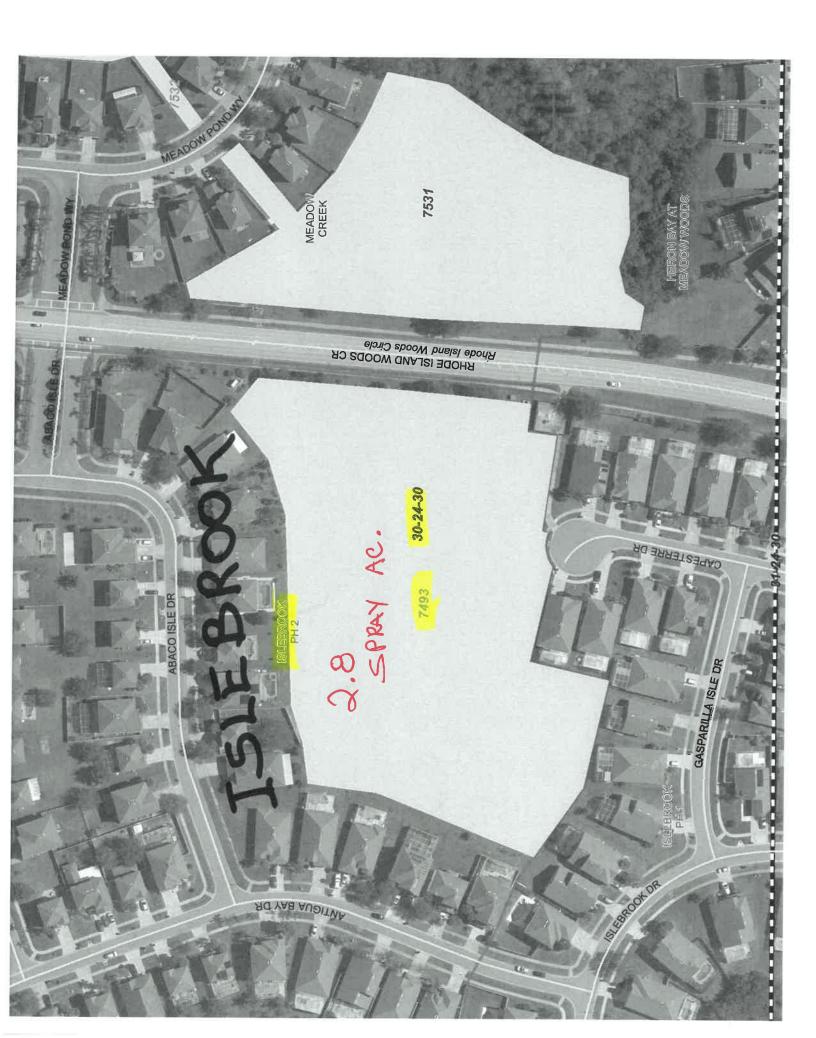
2.7 AC

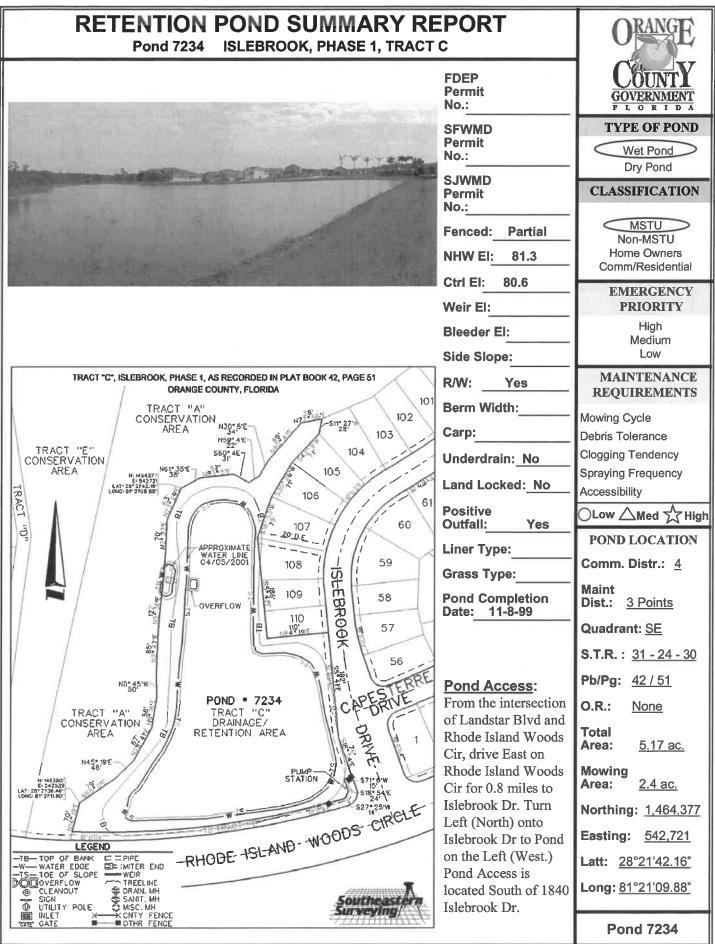


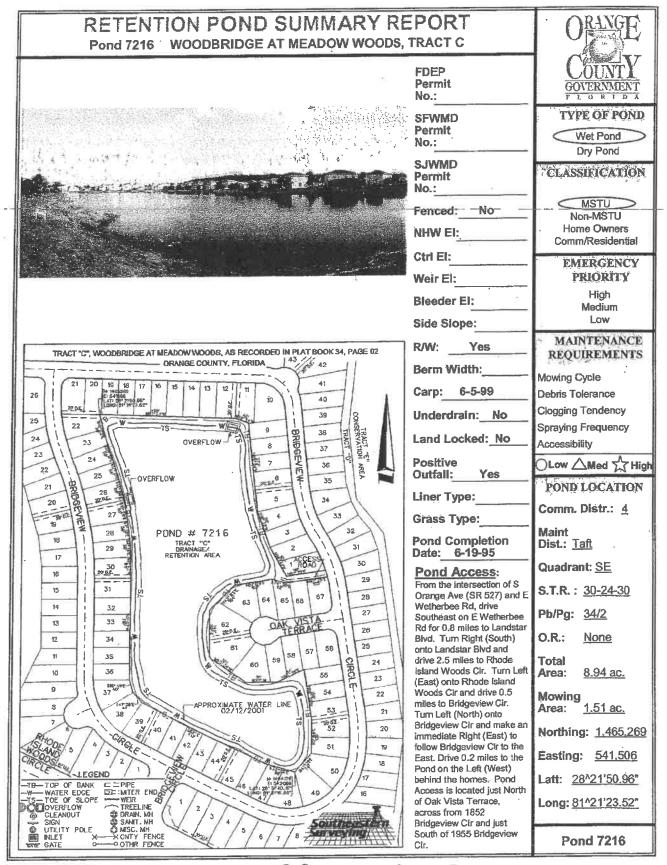
SPRAY 1.15 AC



SPRAY 3.2 AC BOTH PONDS

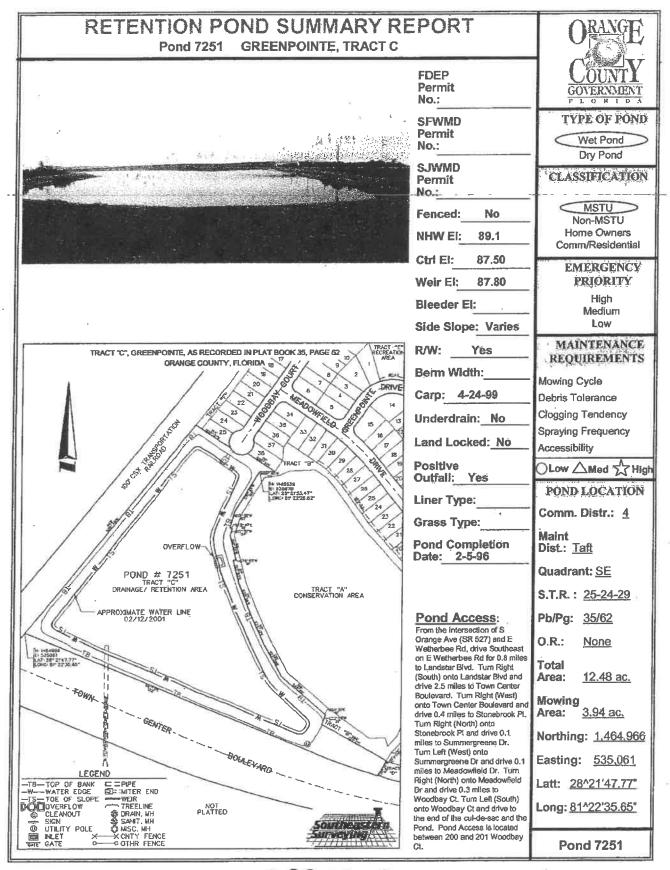




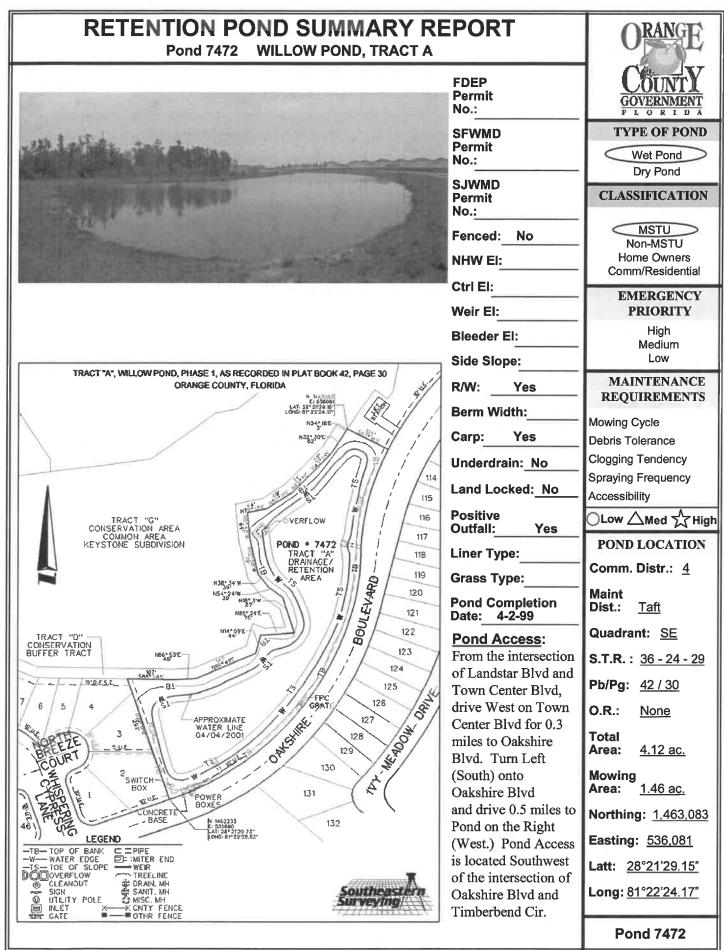


Orange County Roads and Drainage Division

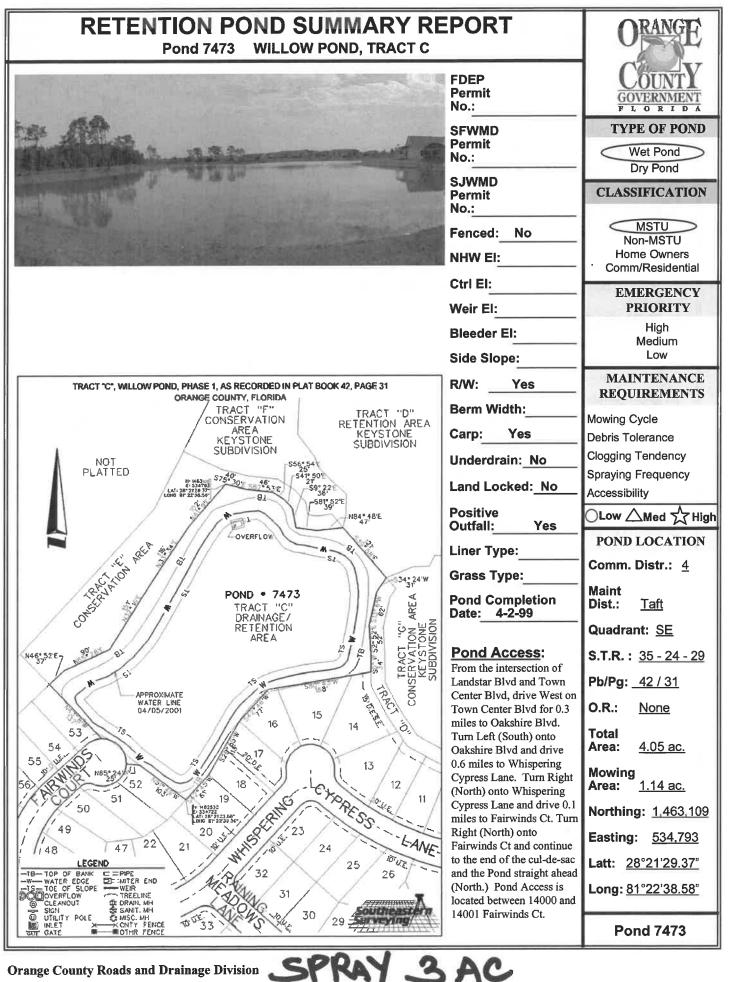
SPRAY G. 5 AC

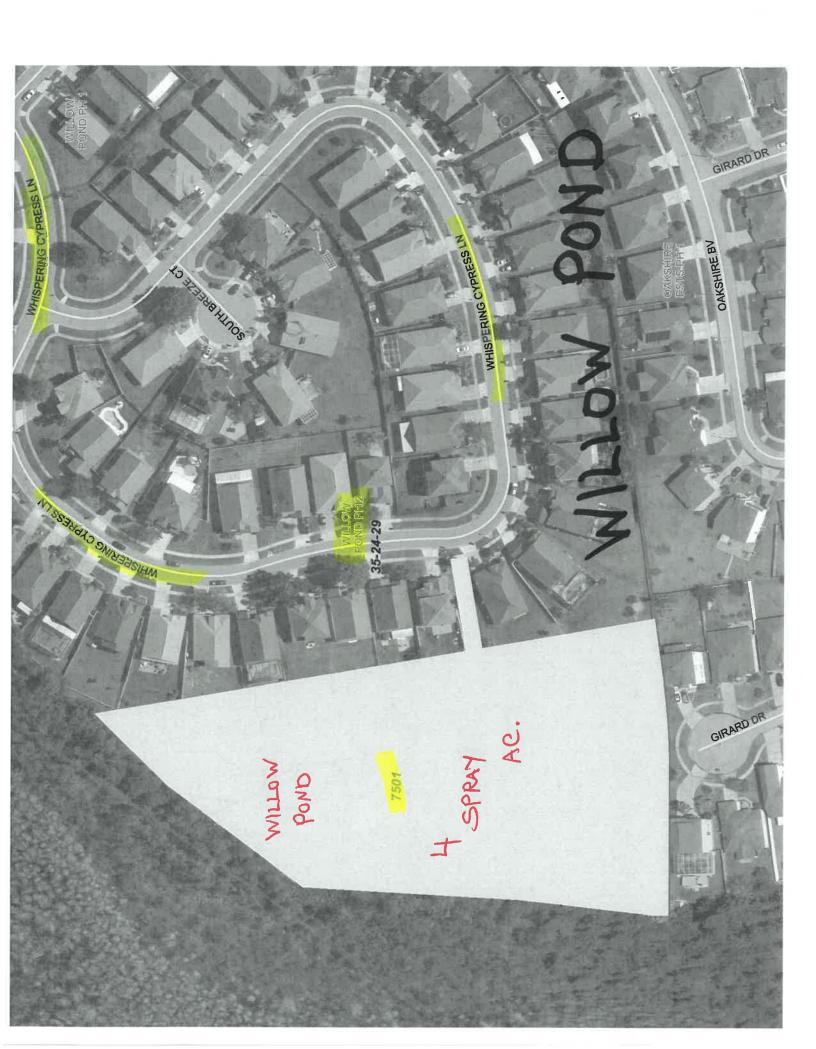


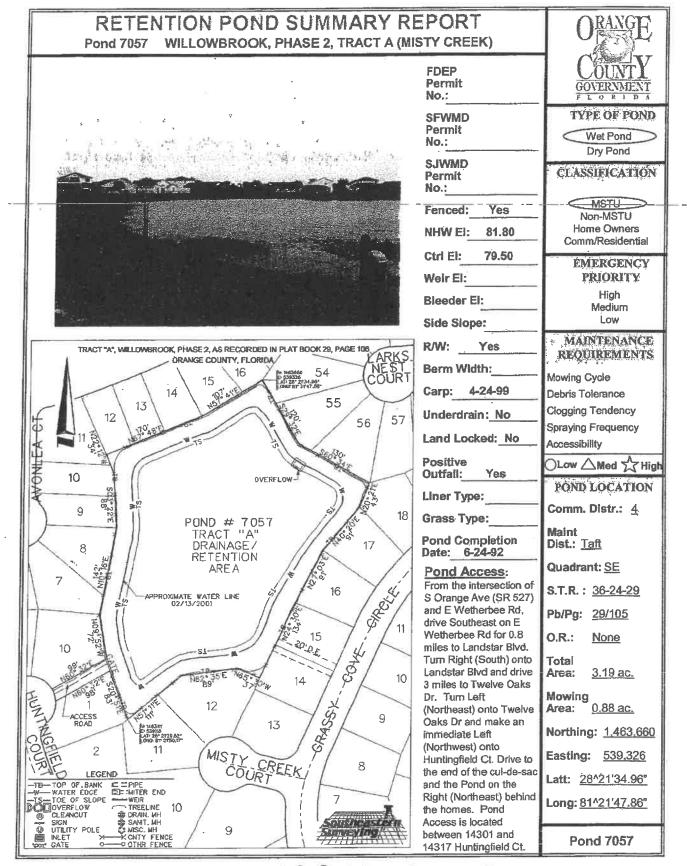
SPRAY 9.5 AC



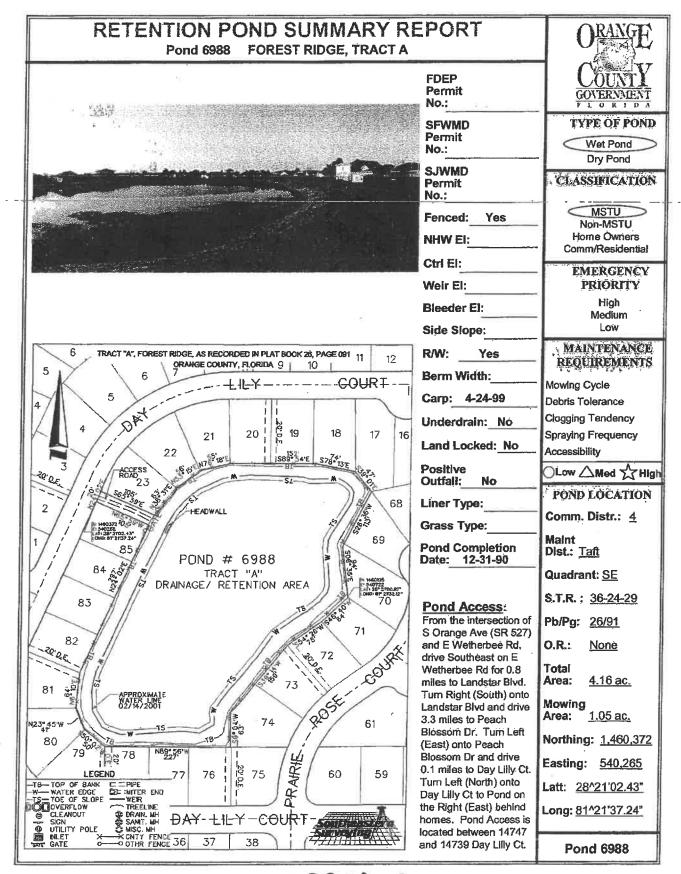
Y 3 AC



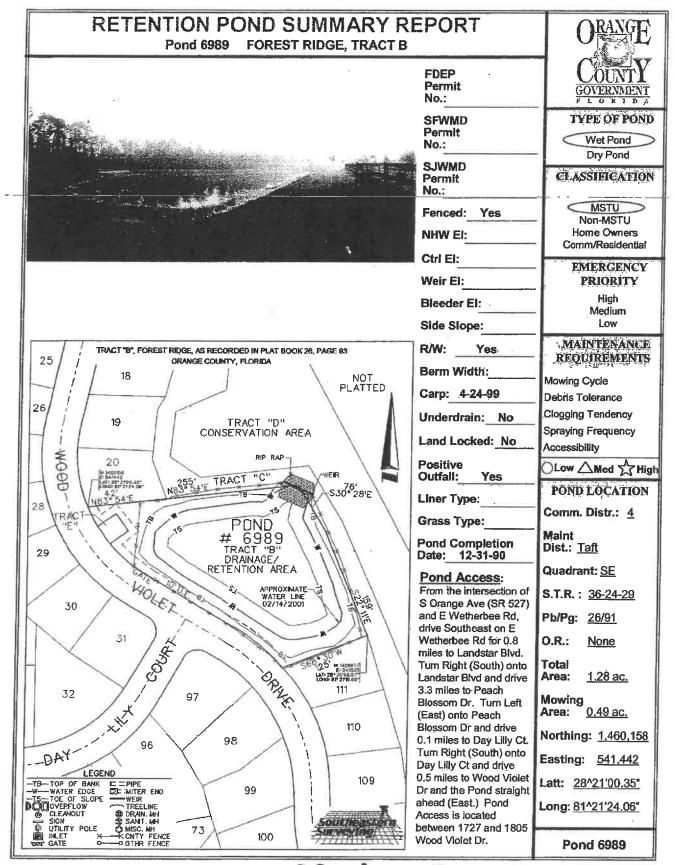




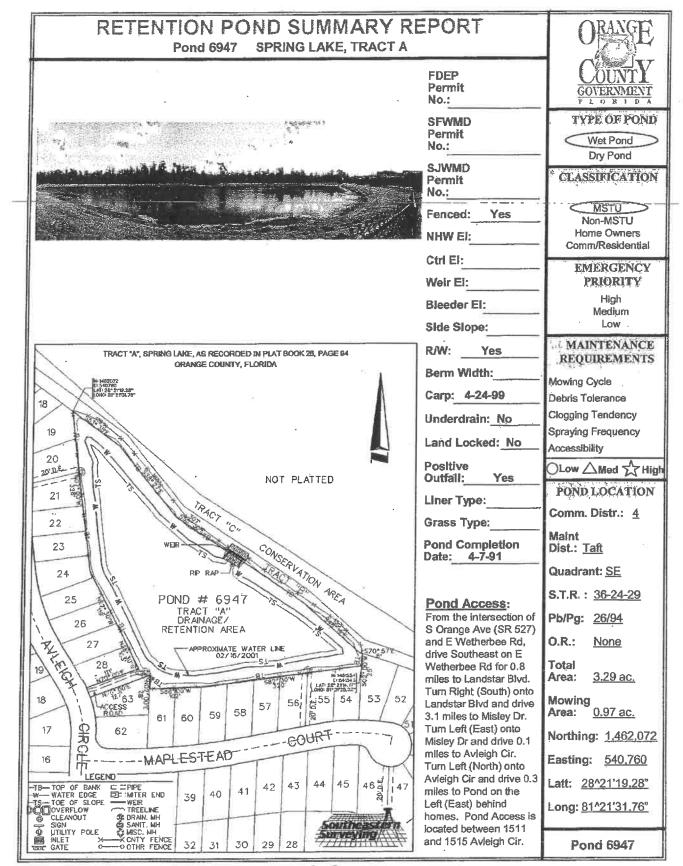
Division SPRAY 2.35 AC



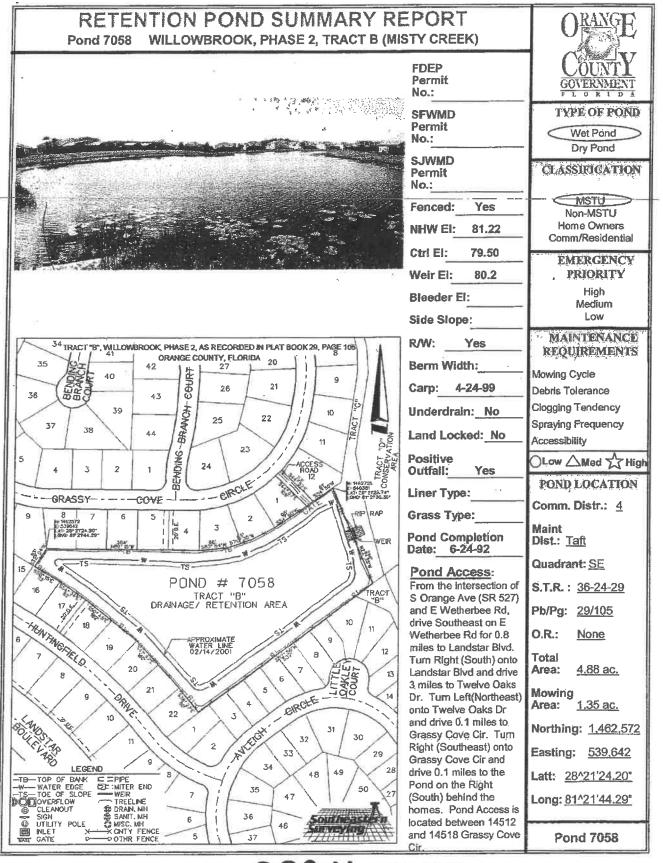
SPRAY 2.5 AC



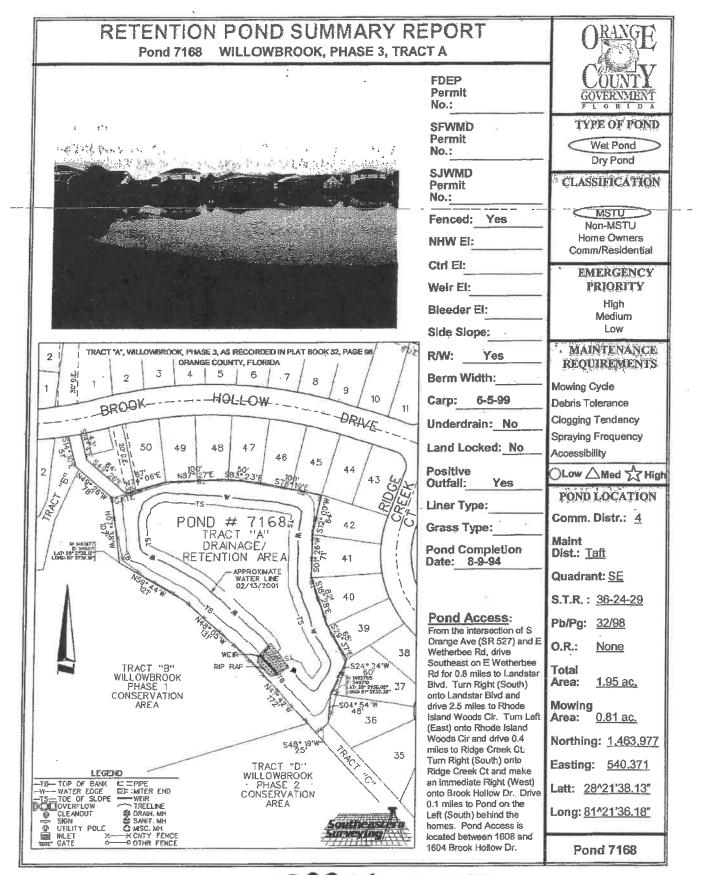
SPRAY 0.5 AC



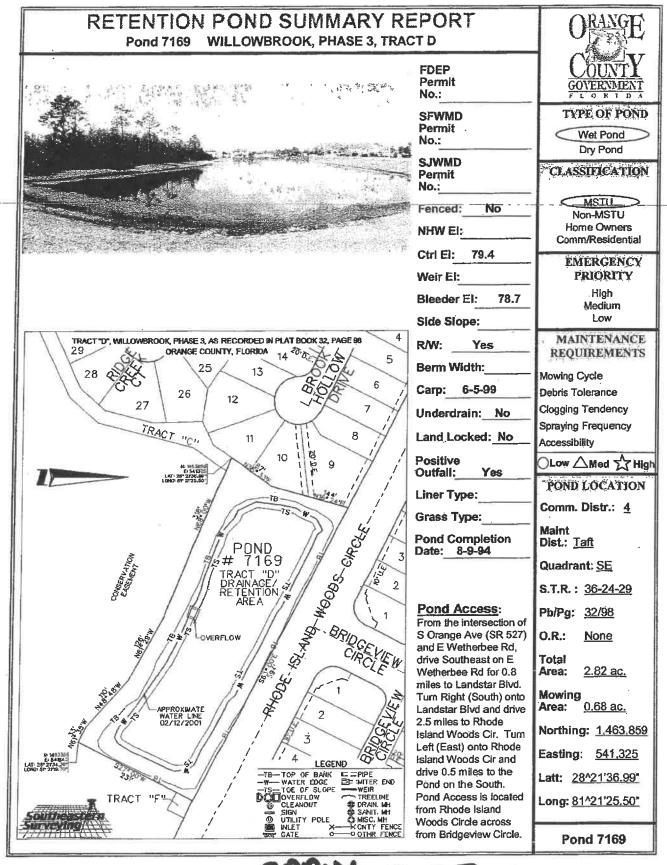
SPRAY 2 AC



vision SPRAY 3.77 AC

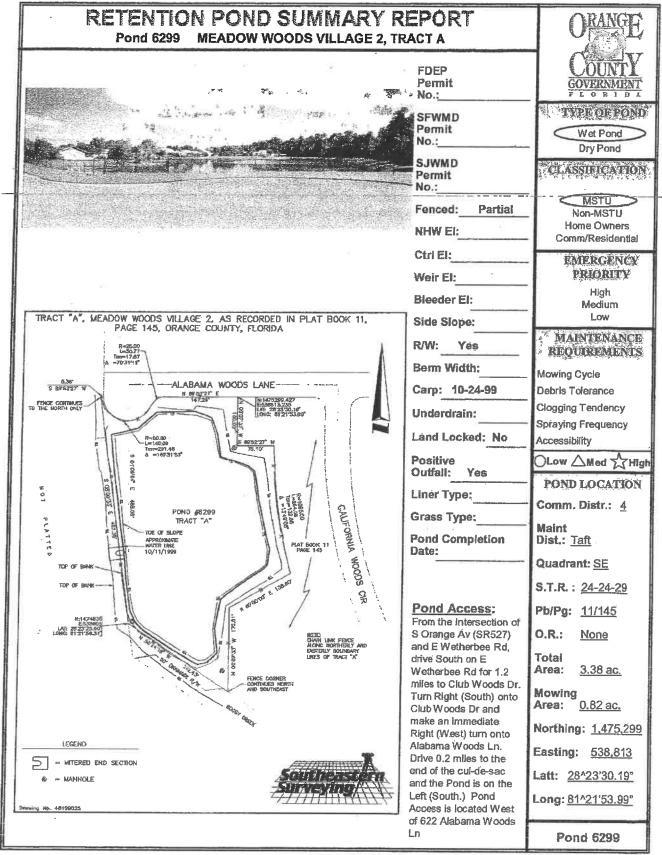


SPRAY 0.75 AC

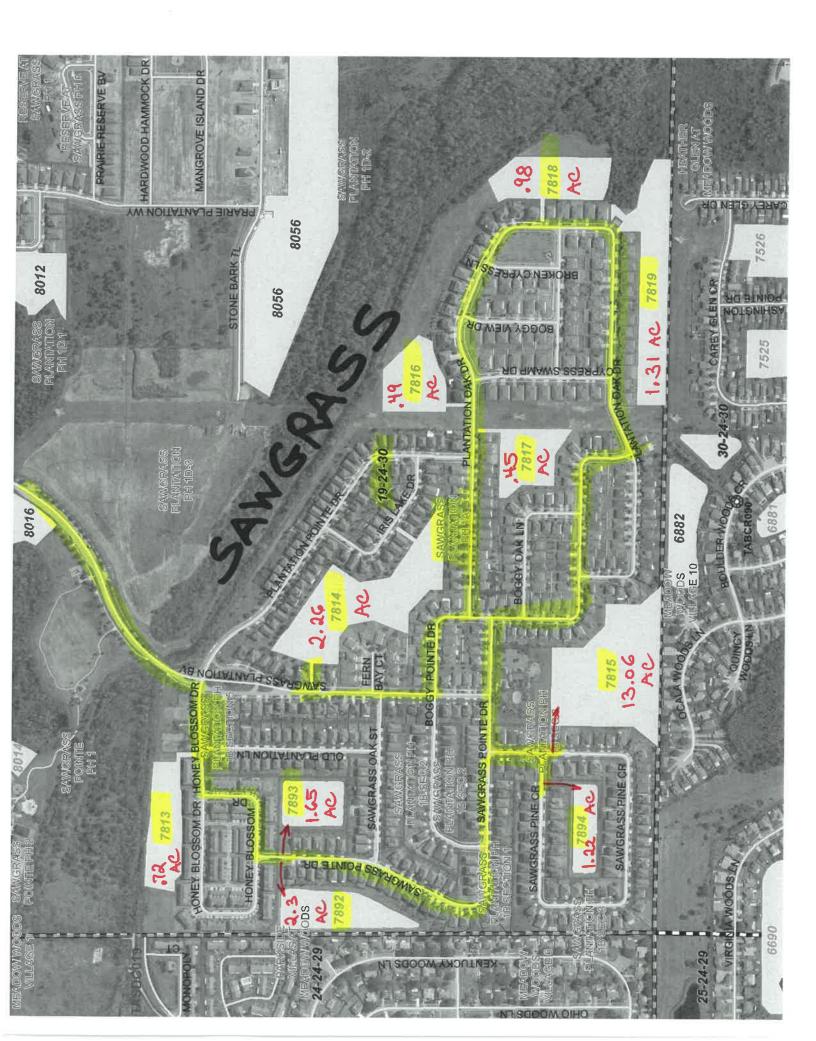


and Drainage Division SPRAY 0.25

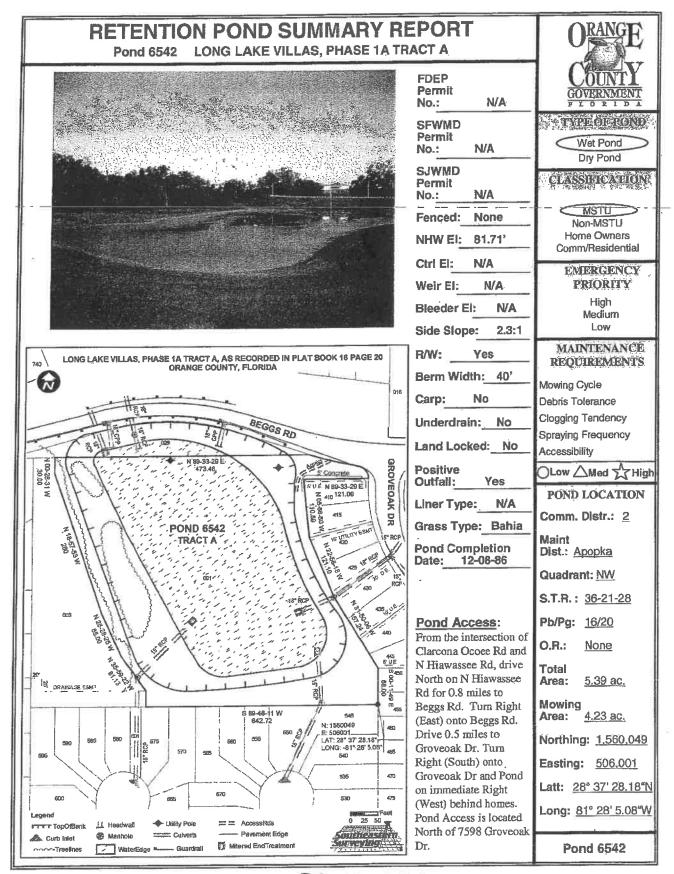




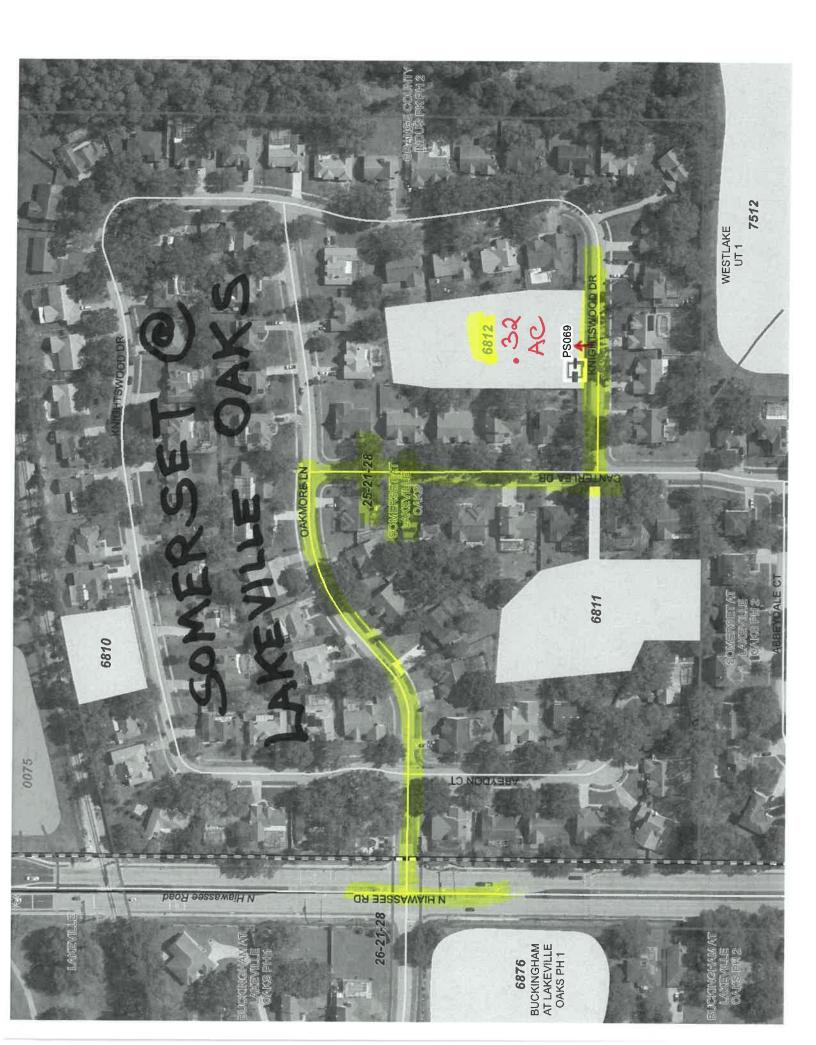
SPRAY 1.93 AC

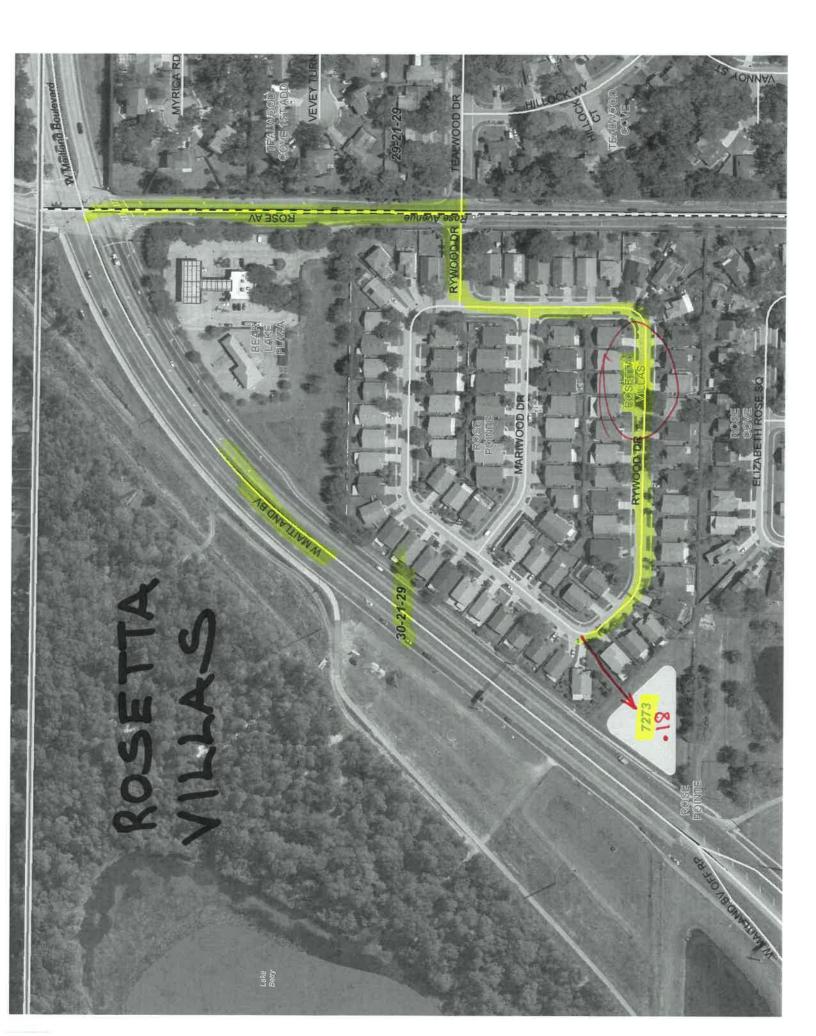






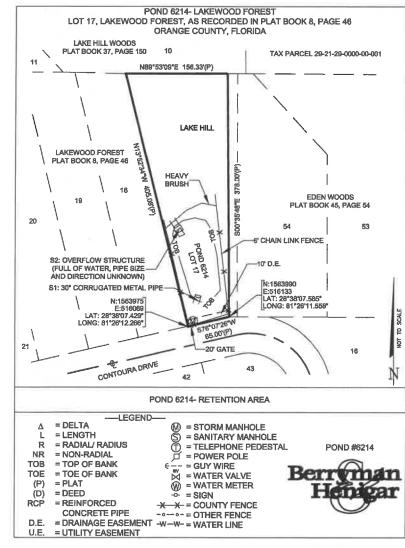
SPRAY 1.16 AC





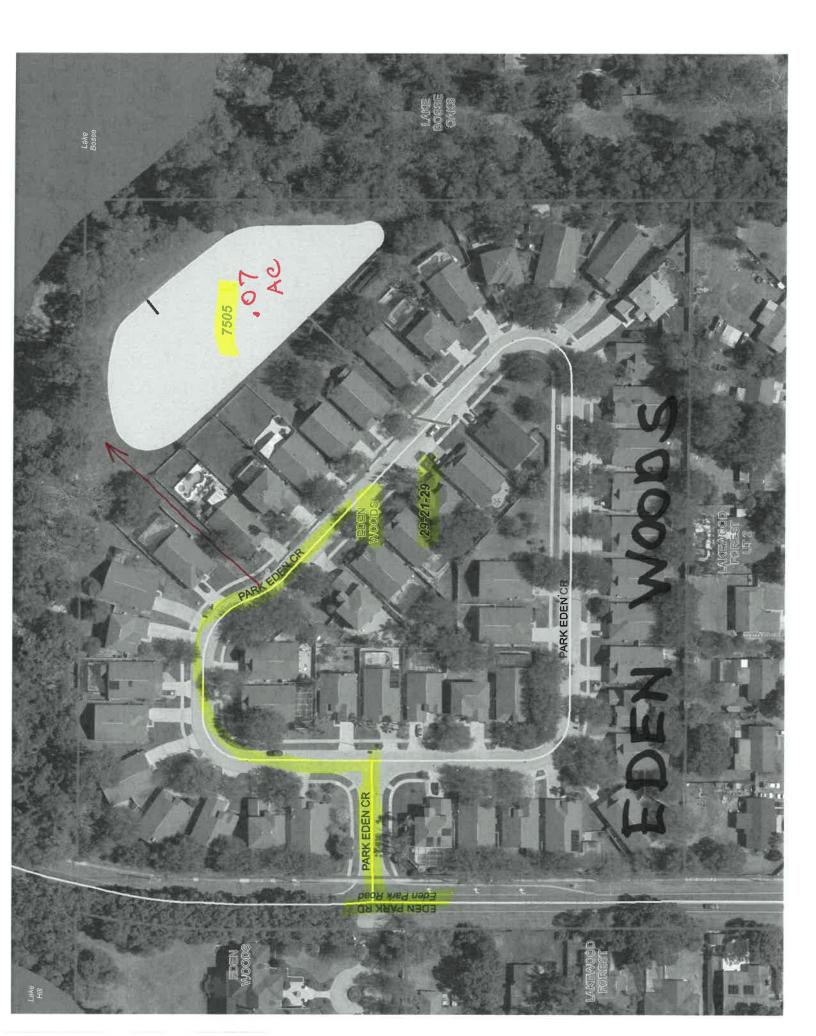
RETENTION POND SUMMARY REP Pond 6214 LAKEWOOD FOREST

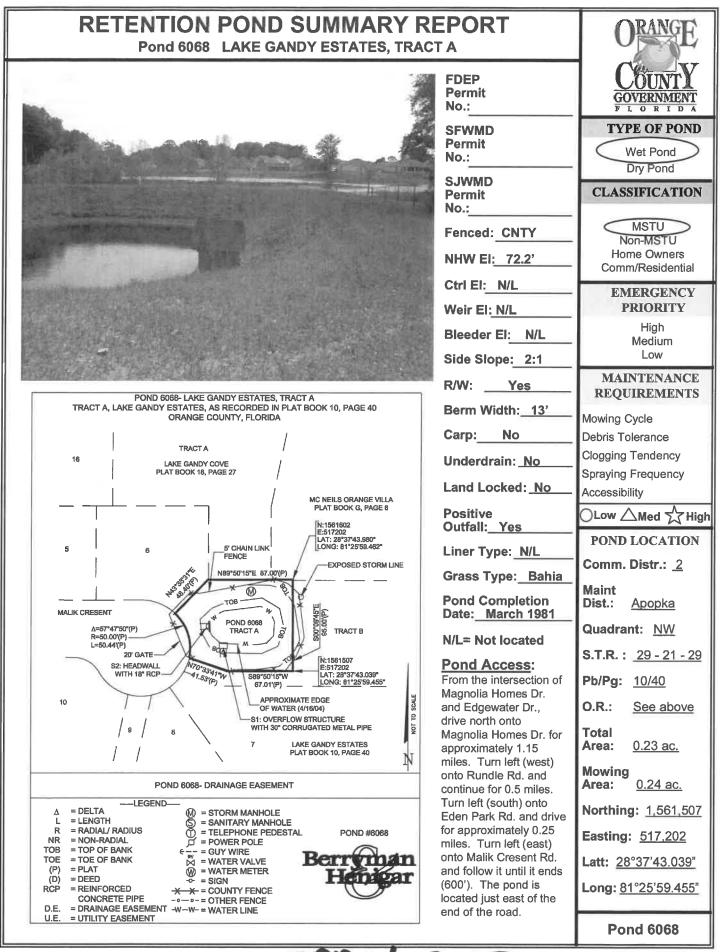




EPORT	ORANGE
FDEP Permit No.:	GOVERNMENT FLORIDA
SFWMD Permit No.:	Wet Pond Dry Pond
SJWMD Permit No.:	CLASSIFICATION
Fenced: CNTY Part.	MSTU Non-MSTU Home Owners
NHW EI: <u>67.0'</u>	Comm/Residential
Ctri El: N/L Weir El: N/L	EMERGENCY PRIORITY
Bleeder El: N/L	High Medium Low
Side Slope: Varies R/W: Yes	MAINTENANCE
Berm Width: 7'	REQUIREMENTS
Carp: No	Mowing Cycle Debris Tolerance
Underdrain: <u>No</u>	Clogging Tendency
Land Locked: <u>No</u>	Spraying Frequency Accessibility
Positive Outfall: Yes	OLow △Med 🏠 High
Liner Type: <u>N/L</u>	POND LOCATION
Grass Type: <u>Bahia</u>	Comm. Distr.: <u>2</u> Maint
Pond Completion Date: April 1978	Dist.: <u>Apopka</u>
N/L= Not located	Quadrant: <u>NW</u>
Pond Access: From the intersection of	S.T.R. : <u>29 - 21 - 29</u> Pb/Pg: <u>8/46</u>
Magnolia Homes Dr. and W. Maitland Blvd., drive south	O.R.: See above
onto Magnolia Homes Rd. for approximately 0.5 miles. Turn left (west) onto Rundle Rd. and follow for	Total Area: <u>0.98 ac.</u>
approximately 0.6 miles. Turn right (north) onto Lake Hill Rd. and continue for 200'. Turn right (east) onto	Mowing Area: <u>0.29 ac.</u>
Ashmeade Rd. and follow it until it ends (approximately	Northing: <u>1,563,990</u>
500'). Turn left (north) onto Iveywood Ave. and continue	Easting: <u>516,133</u>
until it ends (700'). Tum left (west) onto Contoura Dr. and drive for approximately	Latt: <u>28°38'07.585</u> "
100'. The pond is located on the right (north) side of the road, 150' offset from	Long: <u>81°26'11.558"</u>
Contoura Dr.	Pond 6214

0.12 AC **Orange County Roads and Drainage Division**





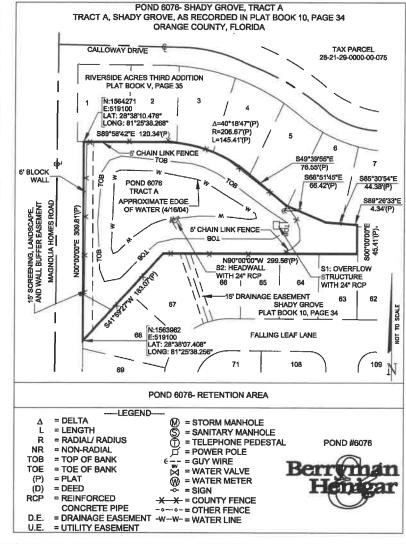
1 0.07 AC





RETENTION POND SUMMARY REI Pond 6076 SHADY GROVE, TRACT A

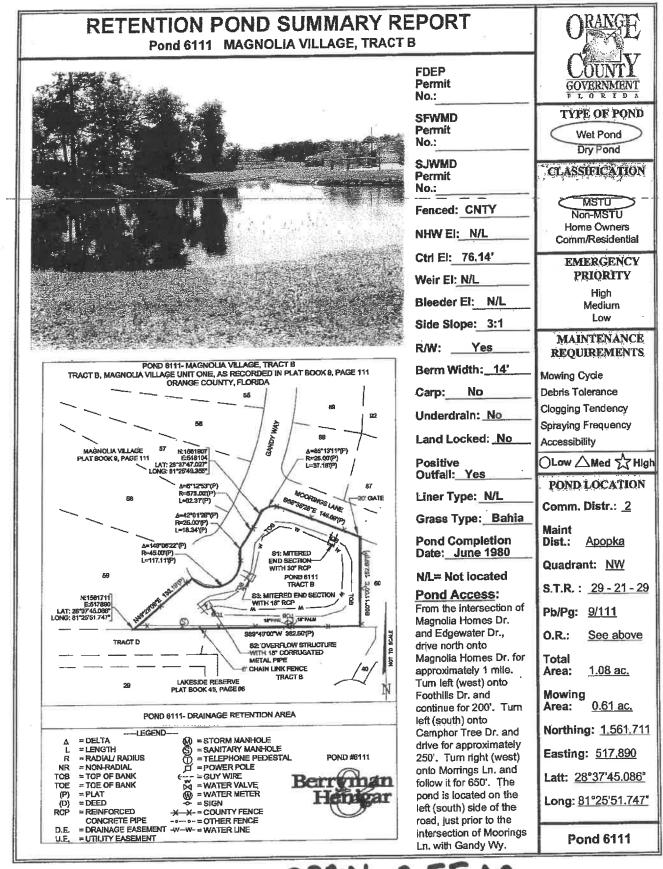




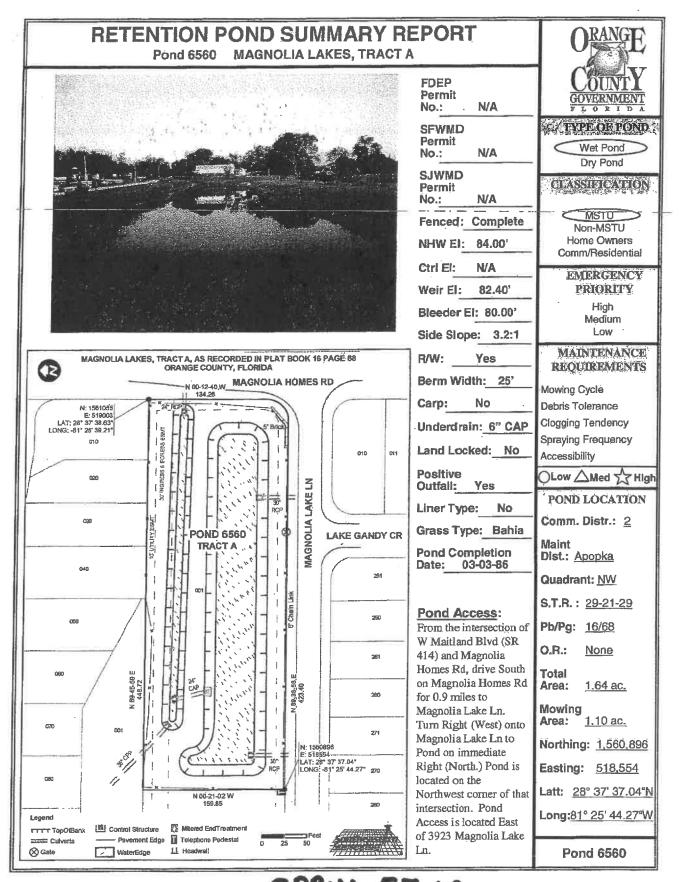
EPORT	ORANGE
FDEP Permit No.:	GOVERNMENT FLORIDA
SFWMD Permit No.:	Wet Pond Dry Pond
SJWMD Permit No.:	CLASSIFICATION
Fenced: CNTY	MSTU Non-MSTU
NHW EI: 75.00'	Home Owners Comm/Residential
Ctrl El: 75.00'	EMERGENCY
Weir El: N/L	PRIORITY High
Bleeder El: N/L	Medium
Side Slope: Varies	Low
R/W: <u>Yes</u>	REQUIREMENTS
Berm Width: <u>14'</u>	Mowing Cycle
Carp: No	Debris Tolerance Clogging Tendency
Underdrain: <u>No</u>	Spraying Frequency
Land Locked: <u>No</u>	Accessibility
Positive Outfall: <u>Yes</u>	
Liner Type: Yes	POND LOCATION Comm. Distr.: <u>2</u>
Grass Type: <u>Bahia</u>	Maint
Pond Completion Date: Sept. 1980	Dist.: <u>Apopka</u>
N/L= Not located	Quadrant: <u>NW</u>
Pond Access:	S.T.R. : <u>28 - 21 - 29</u>
From the intersection of Magnolia Homes Dr.	Pb/Pg: <u>10/34</u>
and Edgewater Dr., drive north onto	O.R.: <u>See above</u> Total
Magnolia Homes Dr. for approximately 1.35	Area: <u>1.43 ac.</u>
miles. The pond is located on the right	Mowing Area: <u>0.94 ac.</u>
(east) side of the main road, 350' after the	Northing: <u>1,564,271</u>
intersection of Landscape Ln. with	Easting: <u>519,100</u>
Magnolia Homes Rd.	Latt: 28°38'10.476"
	Long: <u>81°25'38.268"</u>
	Pond 6076

Orange County Roads and Drainage Division

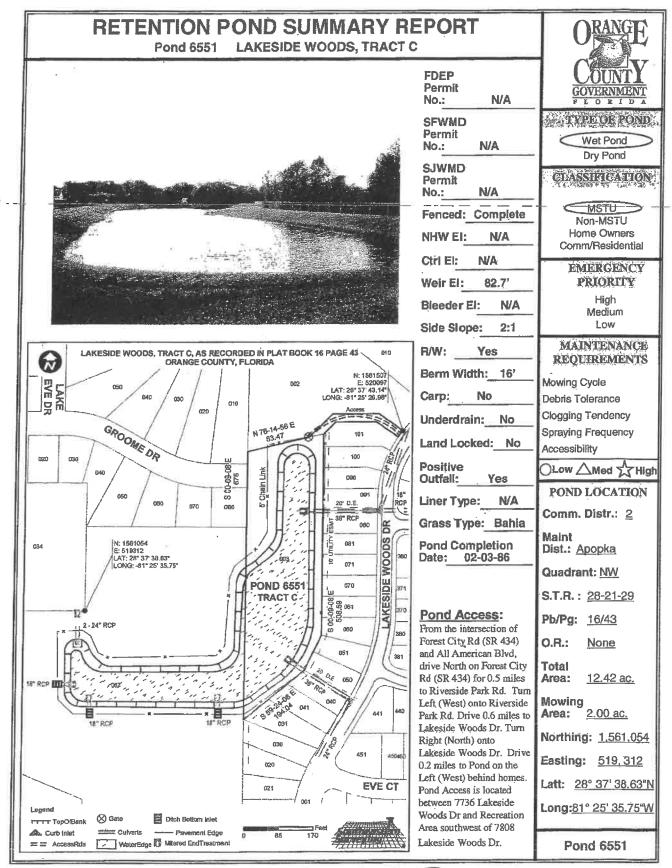
SPRAY 0.29 AC



SPRAY 0.55 AC




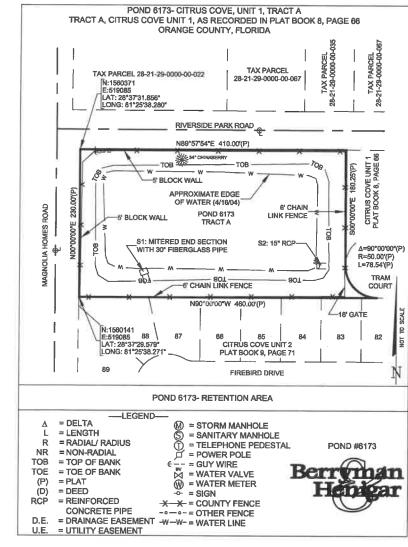
SPRAY . 57 AC INCLUDING DITCH



SPRAY 2.5 AC

RETENTION POND SUMMARY RE Pond 6173 CITRUS COVE, UNIT 1, TRACT A






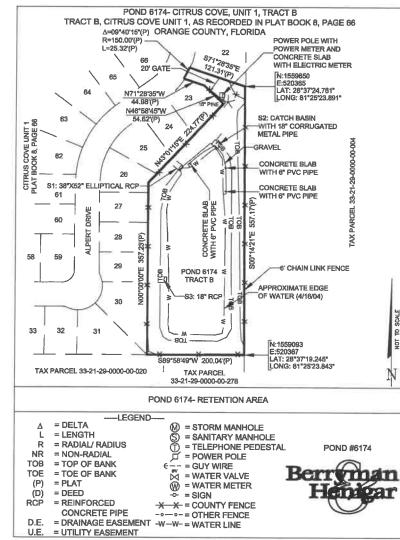
EPORT	ORANGE
FDEP Permit No.:	GOVERNMENT FLORIDA
SFWMD Permit No.:	Wet Pond Dry Pond
SJWMD Permit No.:	CLASSIFICATION
Fenced: CNTY	MSTU Non-MSTU
NHW EI: <u>N/L</u>	Home Owners Comm/Residential
Ctrl El: 92.00'	EMERGENCY
Weir El: N/L Bleeder El: N/L	PRIORITY High
Side Slope: Varies	Medium Low
R/W:Yes	MAINTENANCE REQUIREMENTS
Berm Width: <u>19'</u>	Mowing Cycle
Carp: <u>No</u>	Debris Tolerance
Underdrain: <u>No</u>	Clogging Tendency Spraying Frequency
Land Locked: <u>Yes</u>	Accessibility
Positive Outfall: <u>No</u>	OLow △Med ☆ High
Liner Type: <u>N/L</u>	POND LOCATION
Grass Type: <u>Bahia</u>	Comm. Distr.: <u>2</u> Maint
Pond Completion Date: Feb. 1980	Dist.: <u>Apopka</u>
N/L= Not located	Quadrant: <u>NW</u>
Pond Access: From the intersection of Magnolia Homes Dr.	S.T.R. : <u>33 - 21 - 29</u>
	Pb/Pg: <u>8/66</u> O.R.: <u>See above</u>
and Edgewater Dr., drive north onto	Total
Magnolia Homes Dr. for approximately 0.65	Area: <u>2.18 ac.</u>
miles. Turn right (east) onto Riverside Park Dr.	Mowing Area: <u>0.98 ac.</u>
and continue for 350'. The pond is located on the right (south) side of the road, offset 175' from Riverside Park Dr.	Northing: <u>1,560,371</u>
	Easting: <u>519,085</u>
thorade I are Dr.	Latt: <u>28°37'31.856"</u>
	Long: <u>81°25'38.280"</u>
	Pond 6173

.2 AC

Orange County Roads and Drainage Division

RETENTION POND SUMMARY RE Pond 6174 CITRUS COVE, UNIT 1, TRACT E






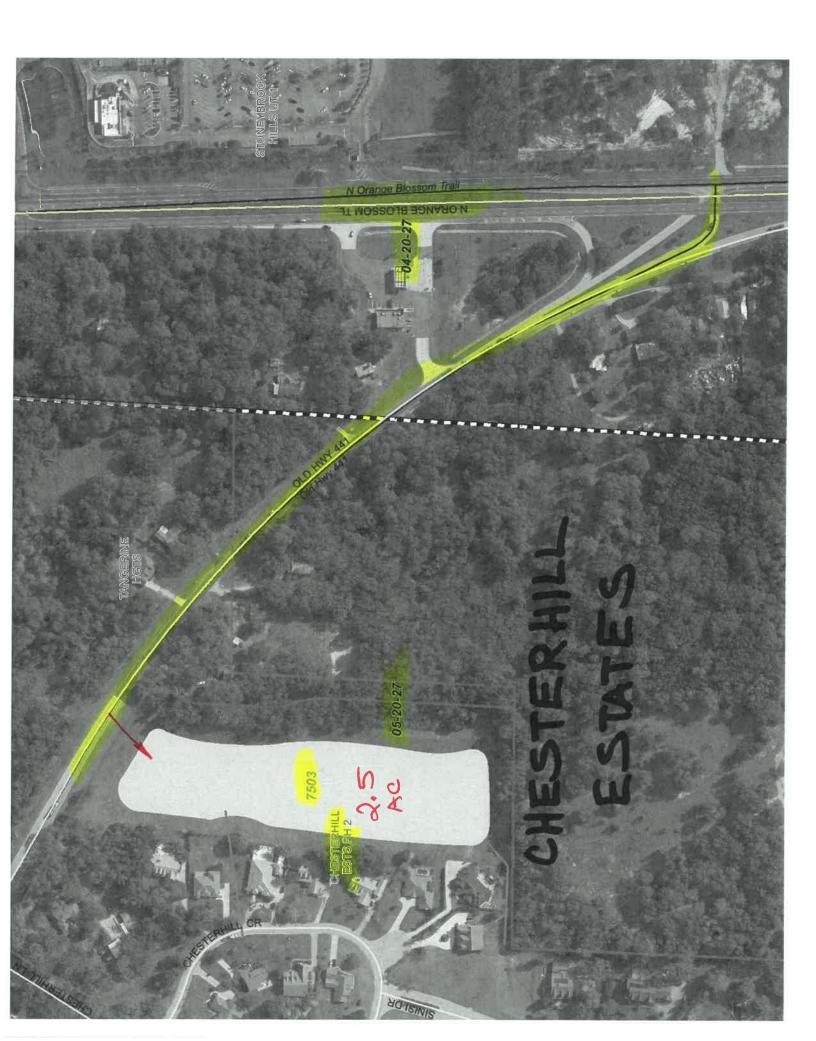
EPORT B	ORANGE
FDEP Permit No.:	GOVERNMENT FLORIDA
SFWMD Permit No.:	Wet Pond Dry Pond
SJWMD Permit No.:	CLASSIFICATION
Fenced: <u>CNTY</u>	MST⊍ Non-MSTU
NHW EI: N/L	Home Owners Comm/Residential
Ctrl El: 93.00'	EMERGENCY
Weir El: <u>N/L</u>	PRIORITY
Bleeder El: N/L	High Medium
Side Slope: 2:1	Low
R/W:Yes	MAINTENANCE REQUIREMENTS
Berm Width: <u>13'</u>	Mowing Cycle
Carp: <u>No</u>	Debris Tolerance
Underdrain: <u>No</u>	Clogging Tendency
Land Locked: <u>No</u>	Spraying Frequency Accessibility
Positive Outfall: <u>Yes</u>	OLow △Med 🏠 High
Liner Type: <u>N/L</u>	POND LOCATION
Grass Type: Bahia	Comm. Distr.: <u>2</u>
Pond Completion Date: <u>April 1980</u>	Maint Dist.: <u>Apopka</u>
N/L= Not located	Quadrant: <u>NW</u>
Pond Access:	S.T.R. : <u>33 - 21 - 29</u>
From the intersection of Magnolia Homes Dr.	Pb/Pg: <u>8/66</u>
and Edgewater Dr., drive north onto	O.R.: <u>See above</u>
Magnolia Homes Dr. for approximately 0.65	Total Area: <u>2.19 ac.</u>
miles. Turn right (east) onto Riverside Park Dr. and continue for 0.2	Mowing Area: <u>1.16 ac.</u>
miles. Turn right (south) onto Alpert Dr. and	Northing: <u>1,559,650</u>
follow it for approximately 0.2 miles.	Easting: <u>520,365</u>
The pond is located on	Latt: 28°37'24.761"
the right (west) side of the road, offset from Alpert Dr. by 200'.	Long: <u>81°25'23.891"</u>
	Pond 6174

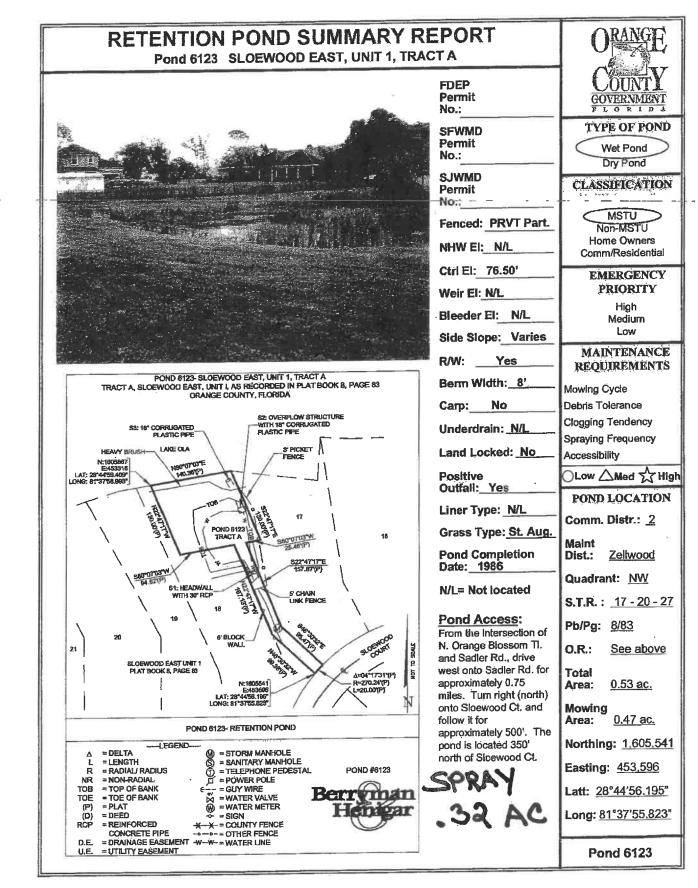
SPRAY 0.99 AC

Orange County Roads and Drainage Division






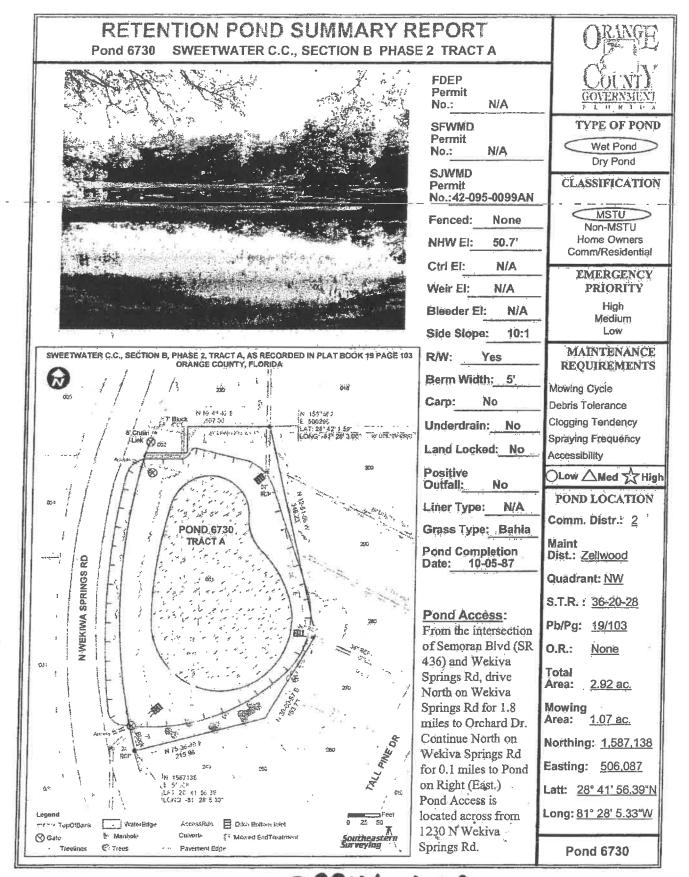




Orange County Roads and Drainage Division







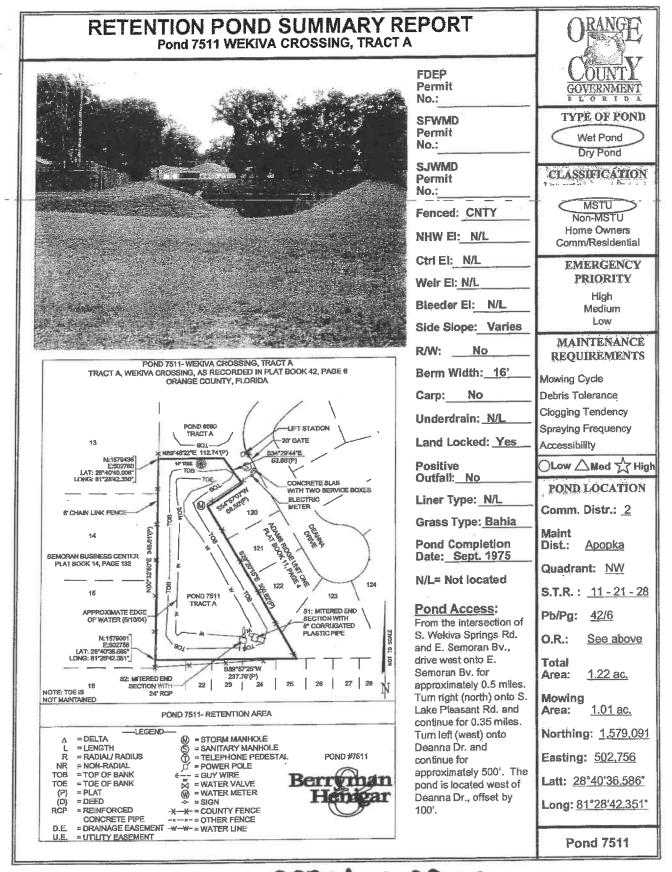
Orange County Roads and Drainage Division

ion SPRAY 1.08 AC

.





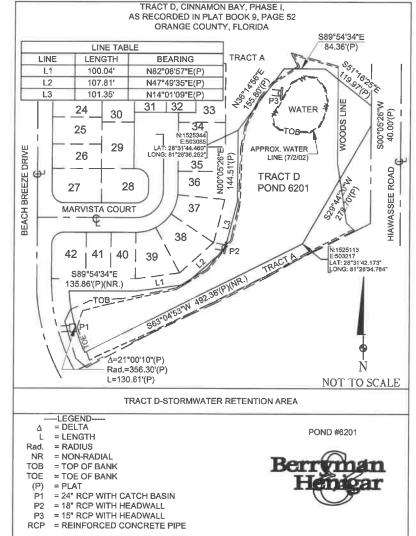


3

SPRAY 0.29 AC

Pond 6201 CINNAMON BAY, PHASE I, TRACT C

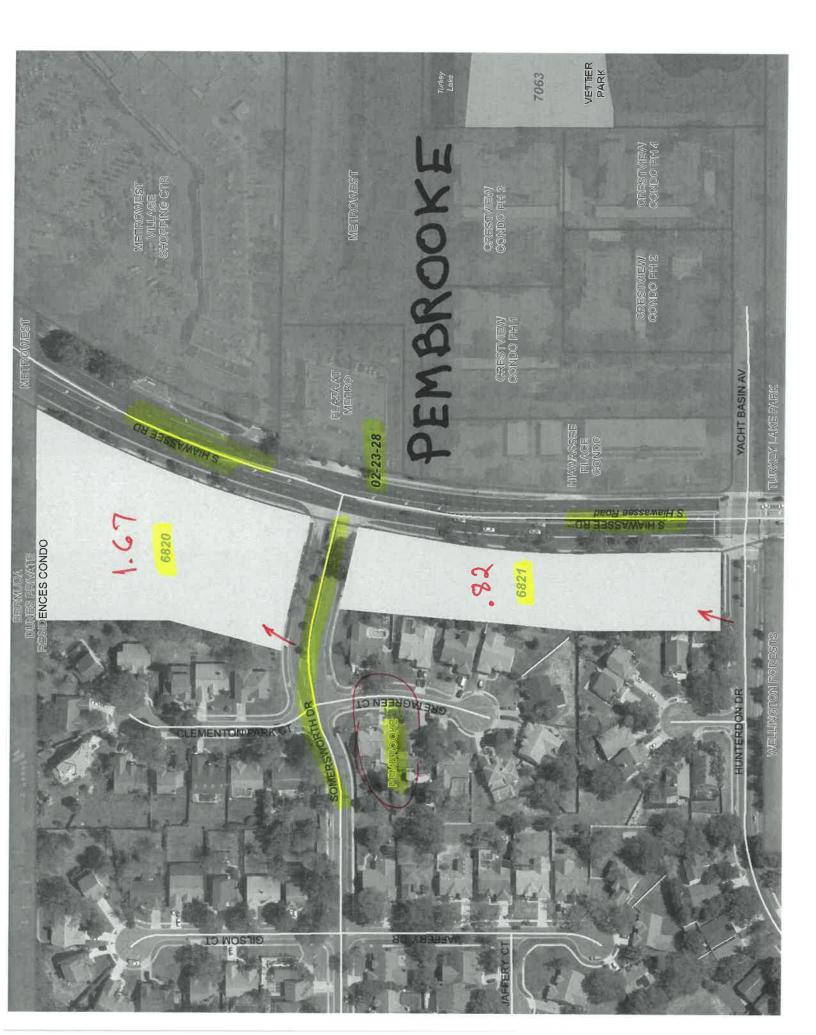


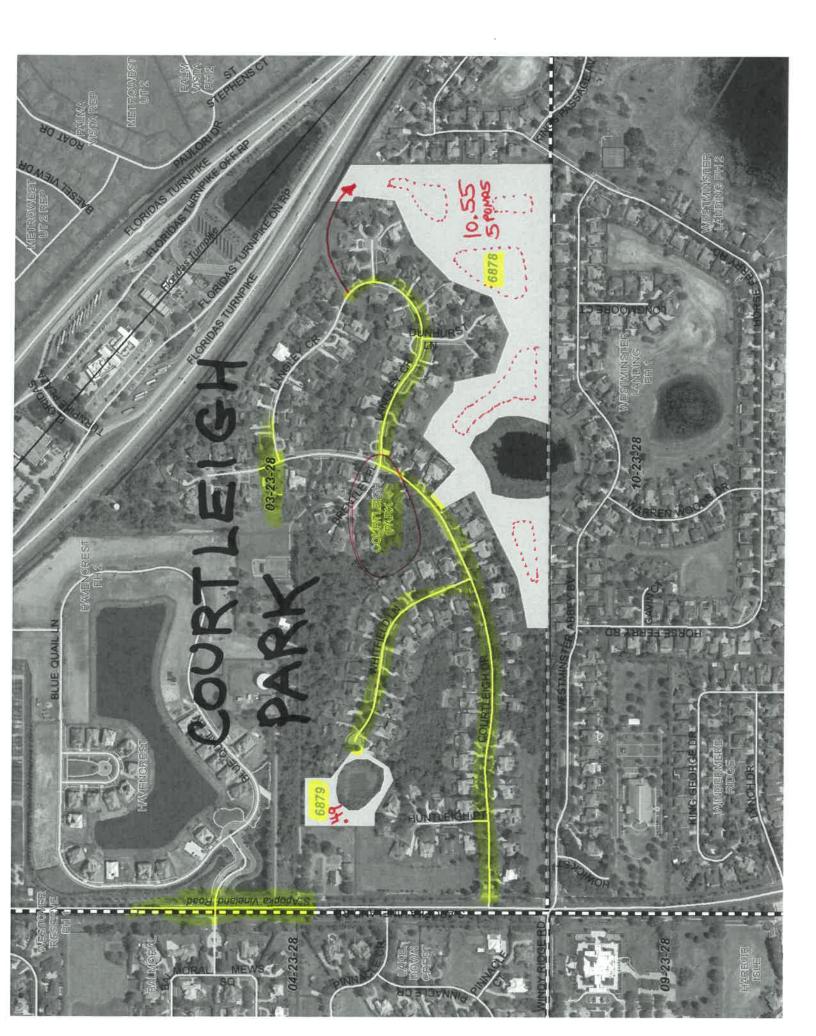


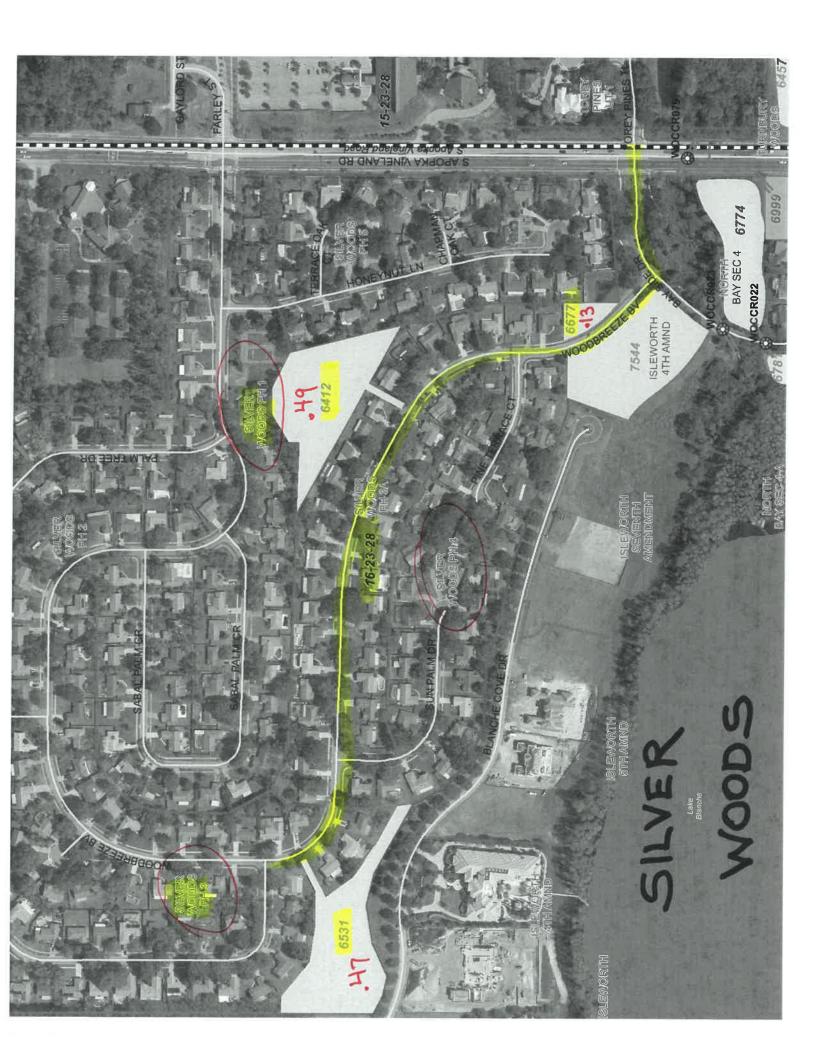
TC	ORANGE
FDEP Permit No.:	GOVERNMENT F L O R I D A
SFWMD Permit No.:	Wet Pond Dry Pond
SJWMD Permit No.:	CLASSIFICATION
Fenced: None	MSTU Non-MSTU
NHW EI:	Home Owners Comm/Residential
Ctrl El: 77.00'	EMERGENCY
Weir El: 81.00'	PRIORITY
Bleeder El:	High Medium
Side Slope: 6:1	Low
R/W: Yes	MAINTENANCE REQUIREMENTS
Berm Width: 20'	-
Carp: No	Mowing Cycle Debris Tolerance
Underdrain: No	Clogging Tendency
Land Locked: No	Spraying Frequency Accessibility
Positive Outfall: Yes	OLow AMed A High
Liner Type:	POND LOCATION
Grass Type: Mixed	Comm. Distr.: <u>1</u>
Pond Completion Date:	Maint Dist.: <u>West Orange</u>
· · · · · · · · · · · · · · · · · · ·	Quadrant: <u>SW</u>
Pond Access: From the intersection of Hiawassee Rd. and Old Winter Garden Rd. (SR526), drive South on Hiawassee Rd. for 0.5 miles to Beach Breeze Dr. Turn right (Southwest) onto S. Hiawassee Rd. (a three- way intersection of	S.T.R. : <u>35 - 22 - 28</u>
	Pb/Pg: <u>09 / 52</u>
	O.R.: <u>None</u>
	Total Area: <u>2.30 ac.</u>
	Mowing Area: <u>2.08 ac.</u>
Beach Breeze Rd., Hiawassee main Rd.	Northing: <u>1,525,344</u>
and S. Hiawassee Rd.) and drive for 500' to the Pond on the Left (West).	Easting: 503,085
	Latt: <u>28°31'44.460"</u>
	Long: <u>81°28'36.252"</u>
	Pond 6201

SPRAY 0.37 AC

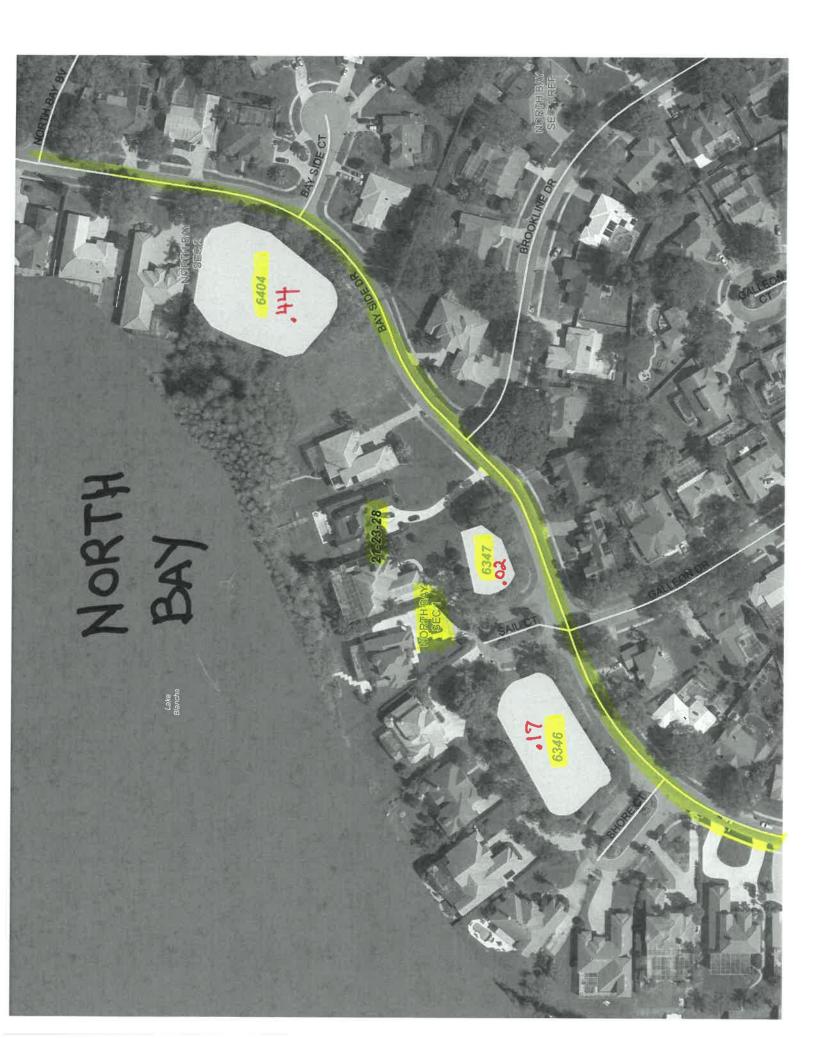
Orange County Roads and Drainage Division

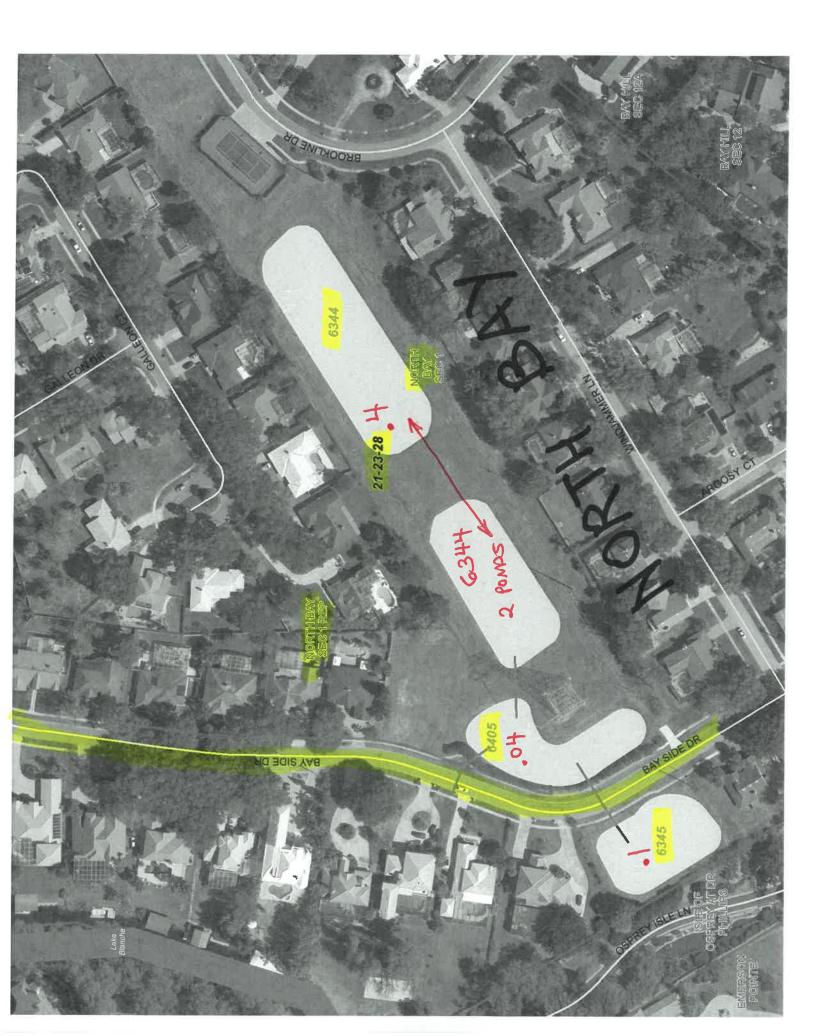


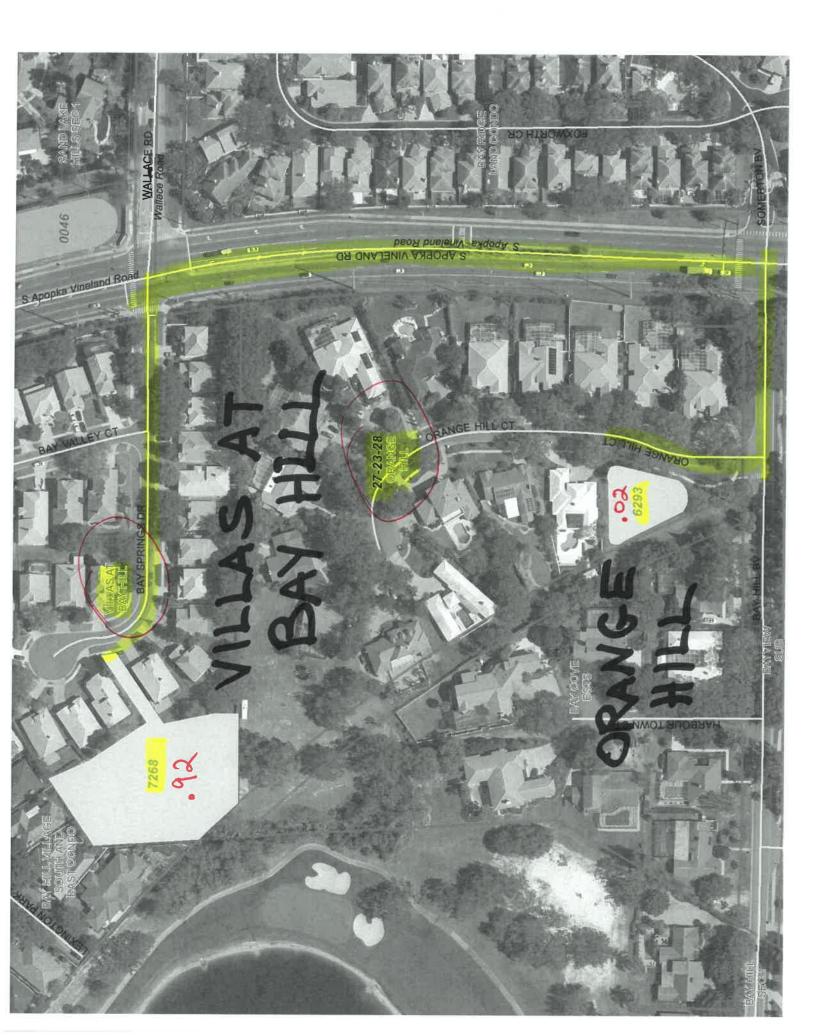


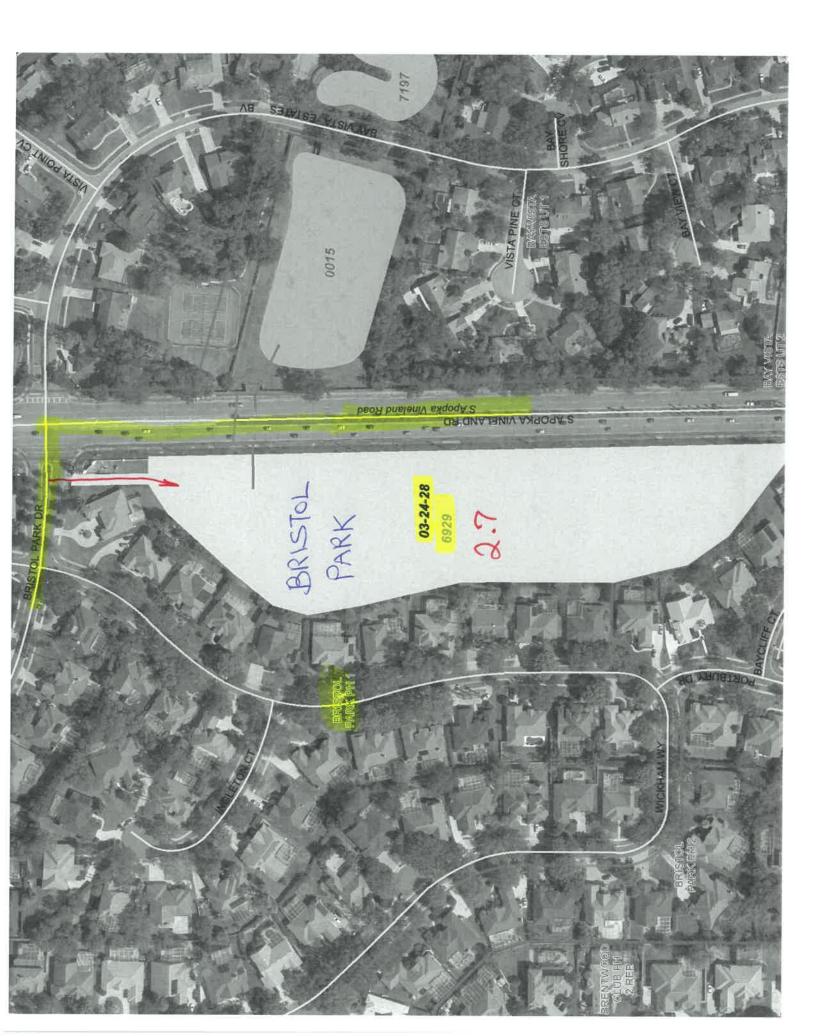






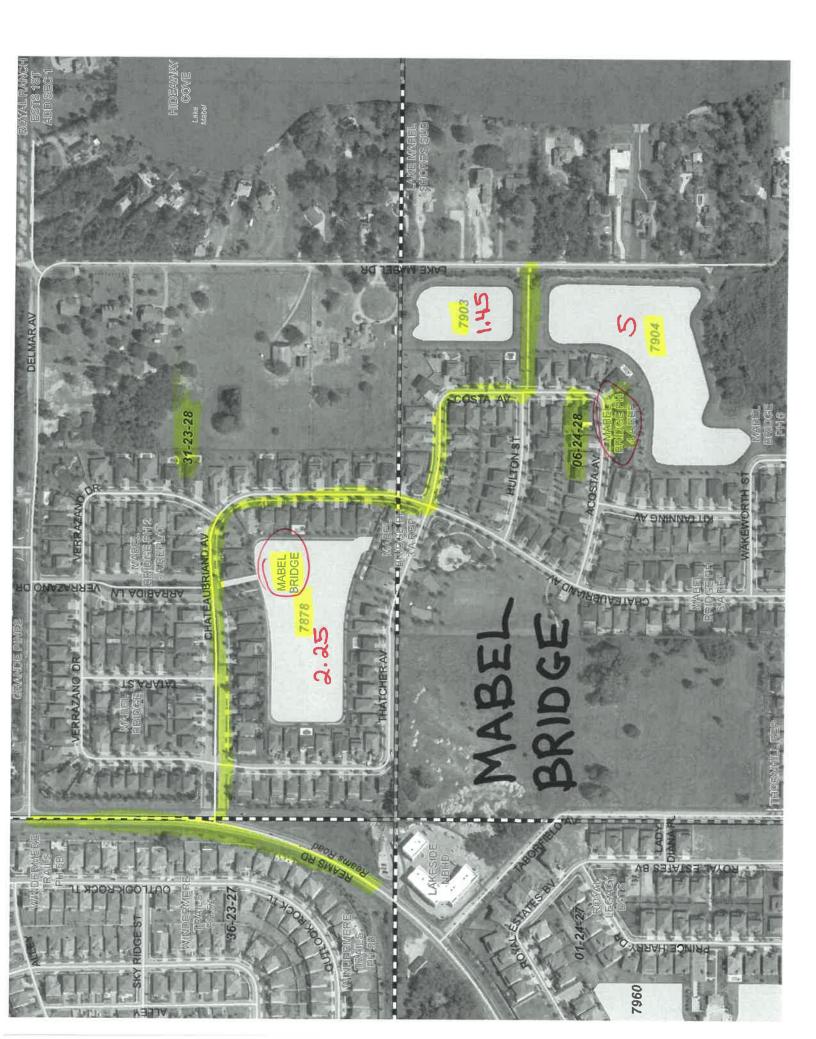


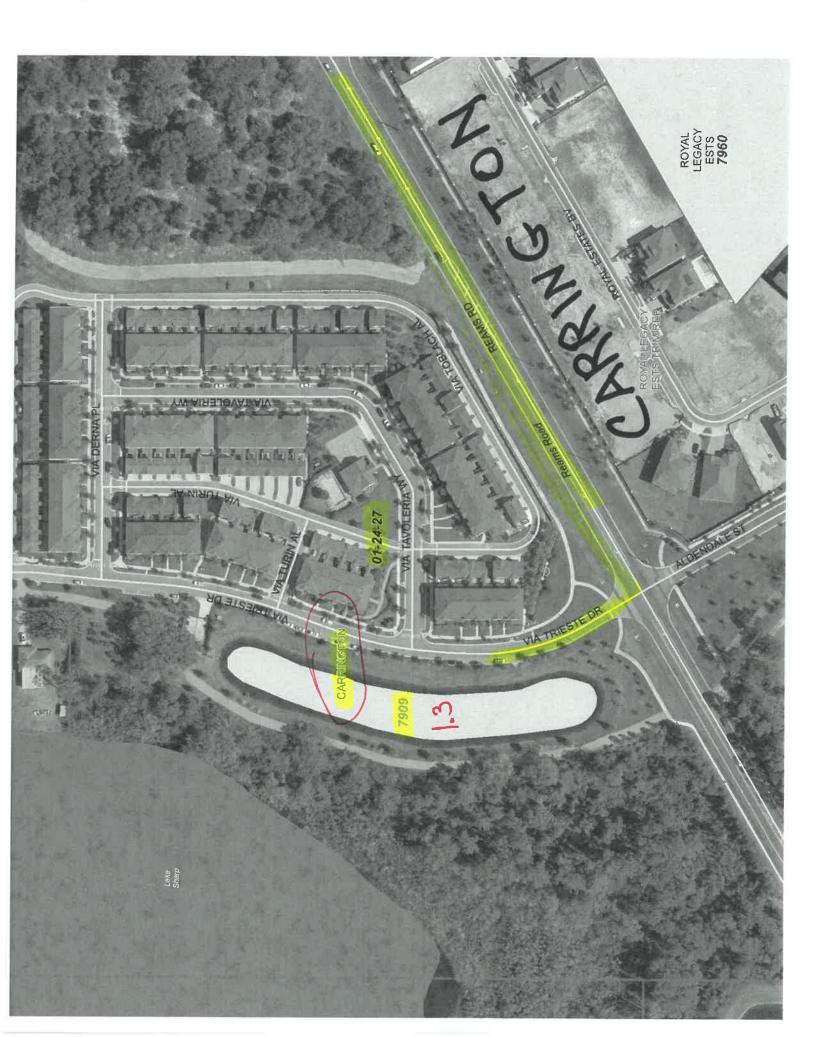






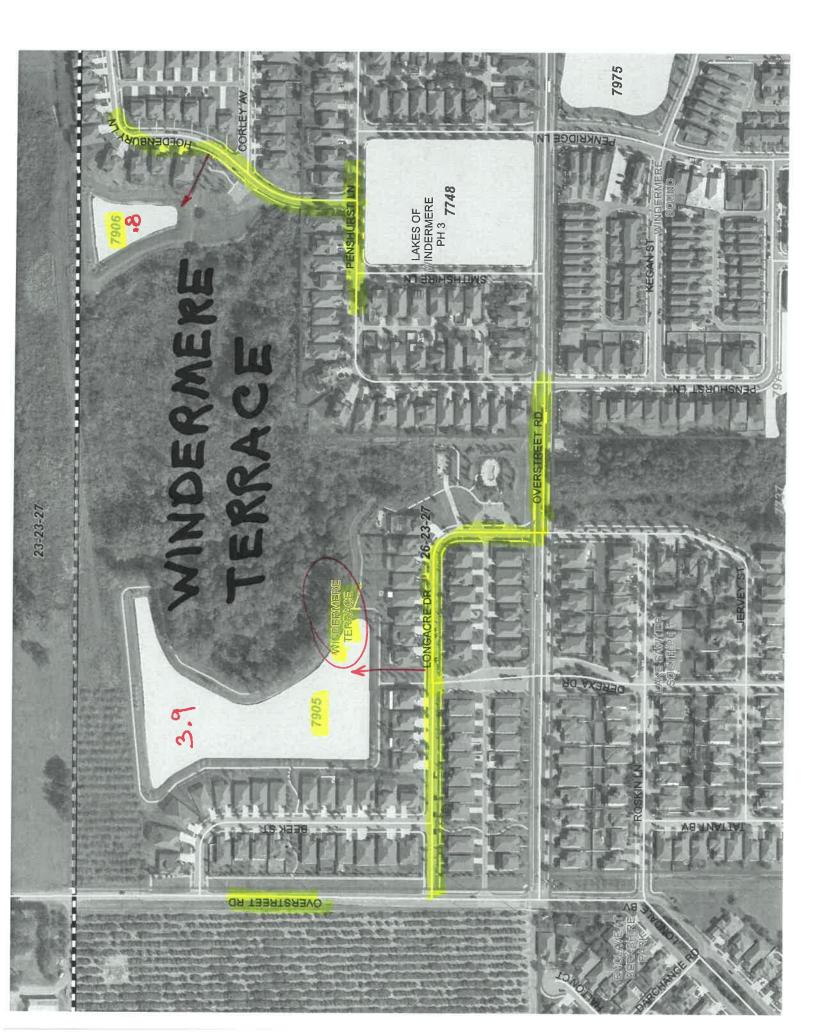


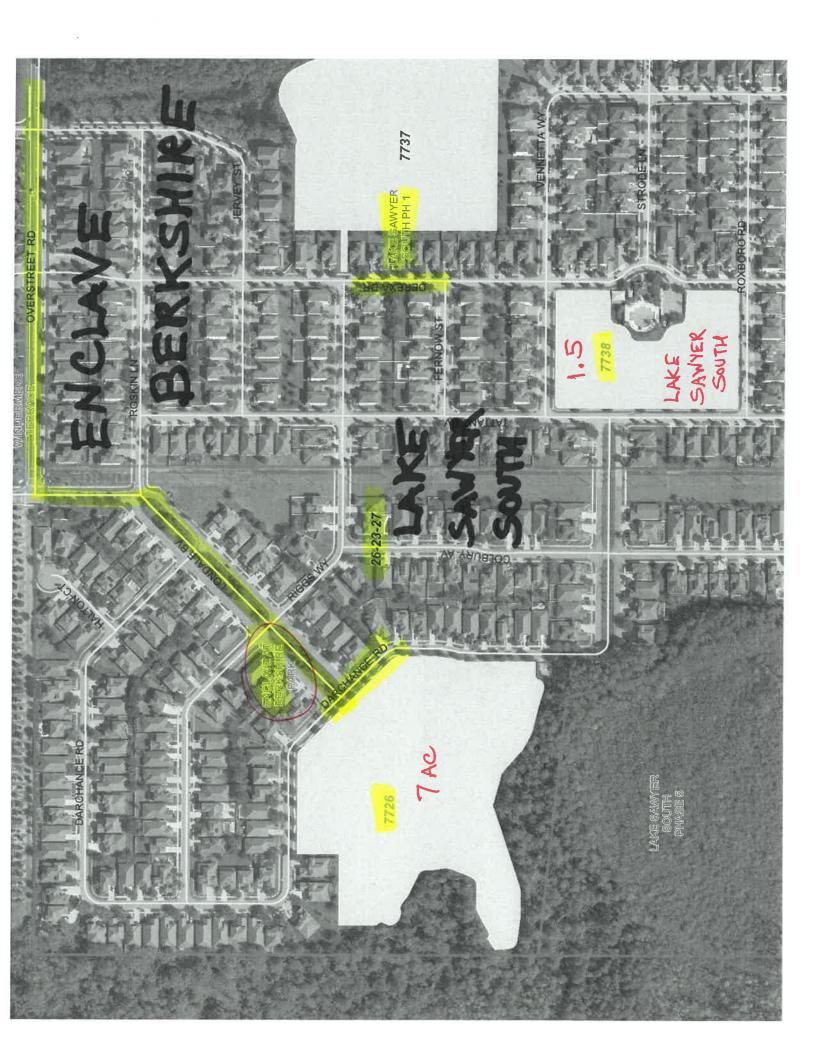


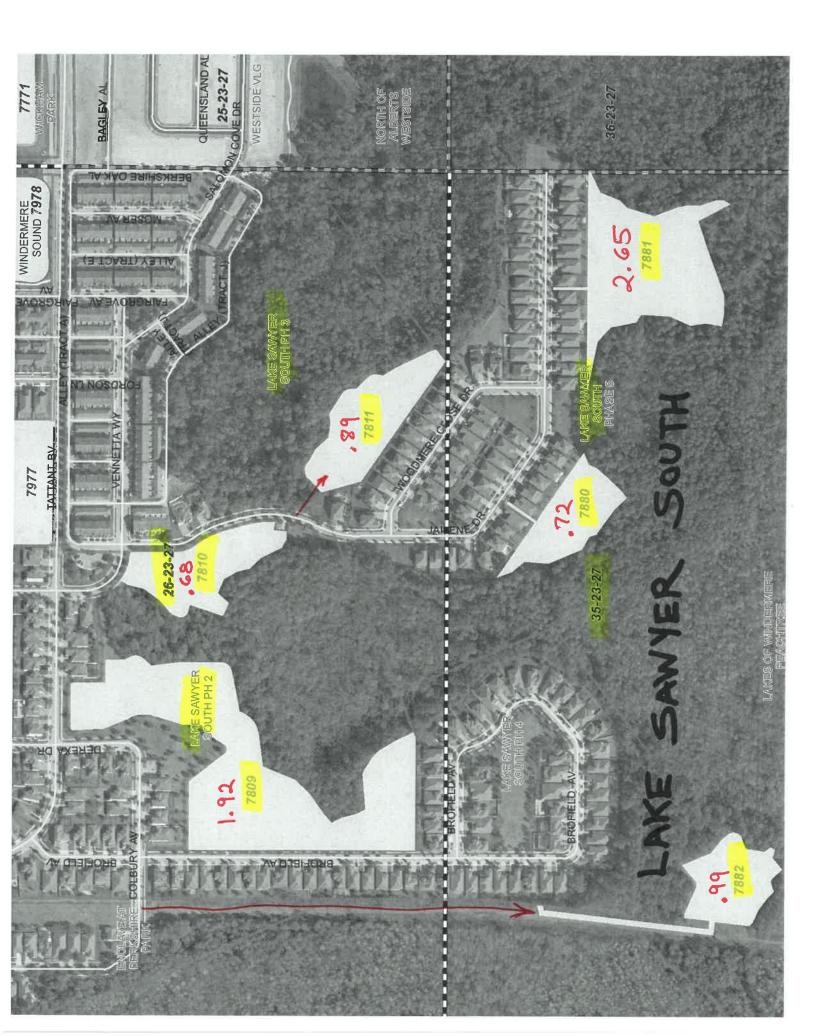




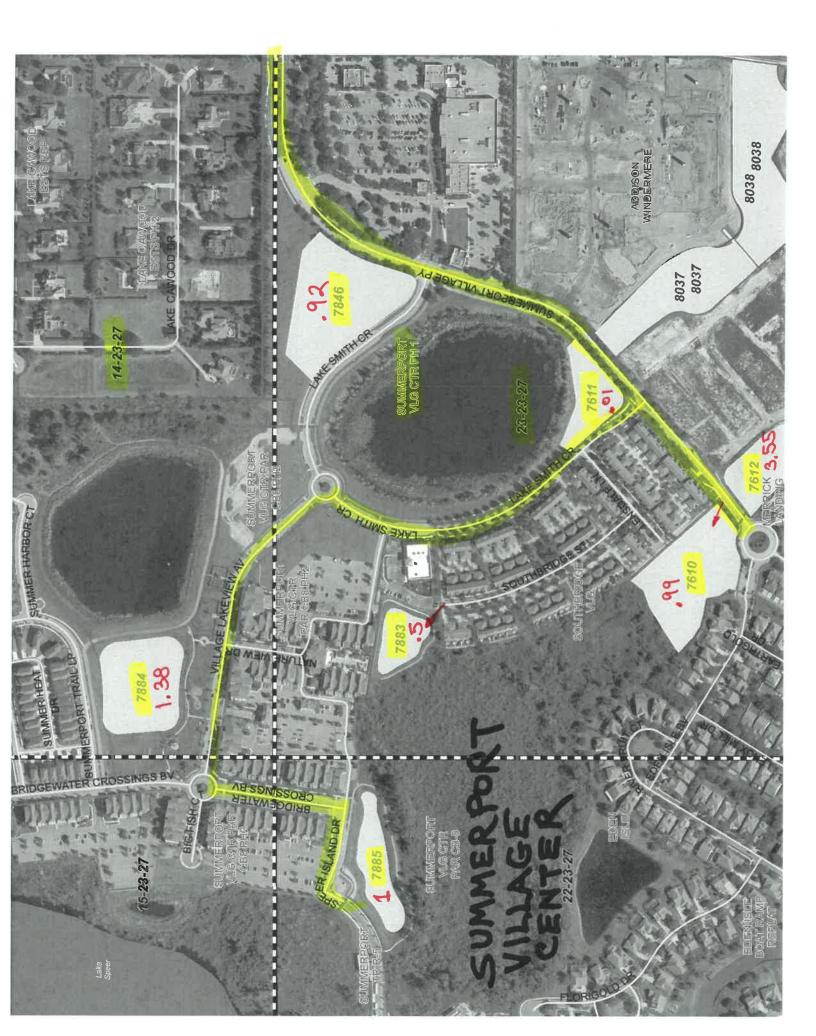




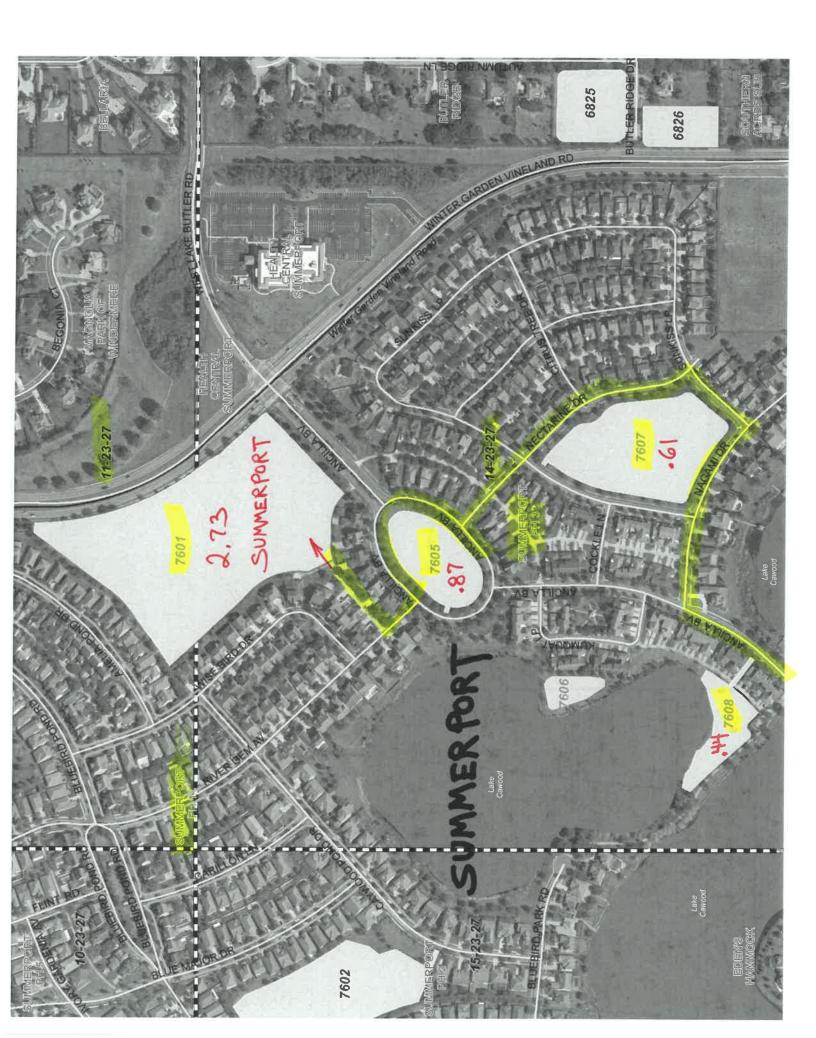


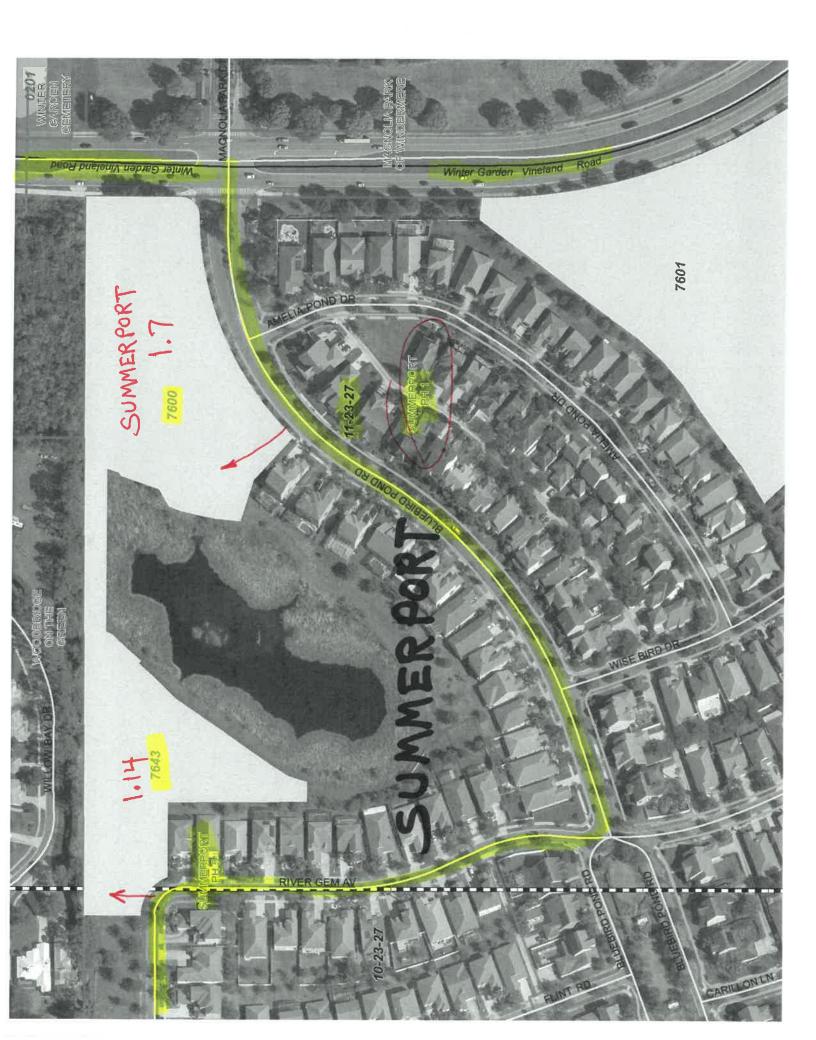


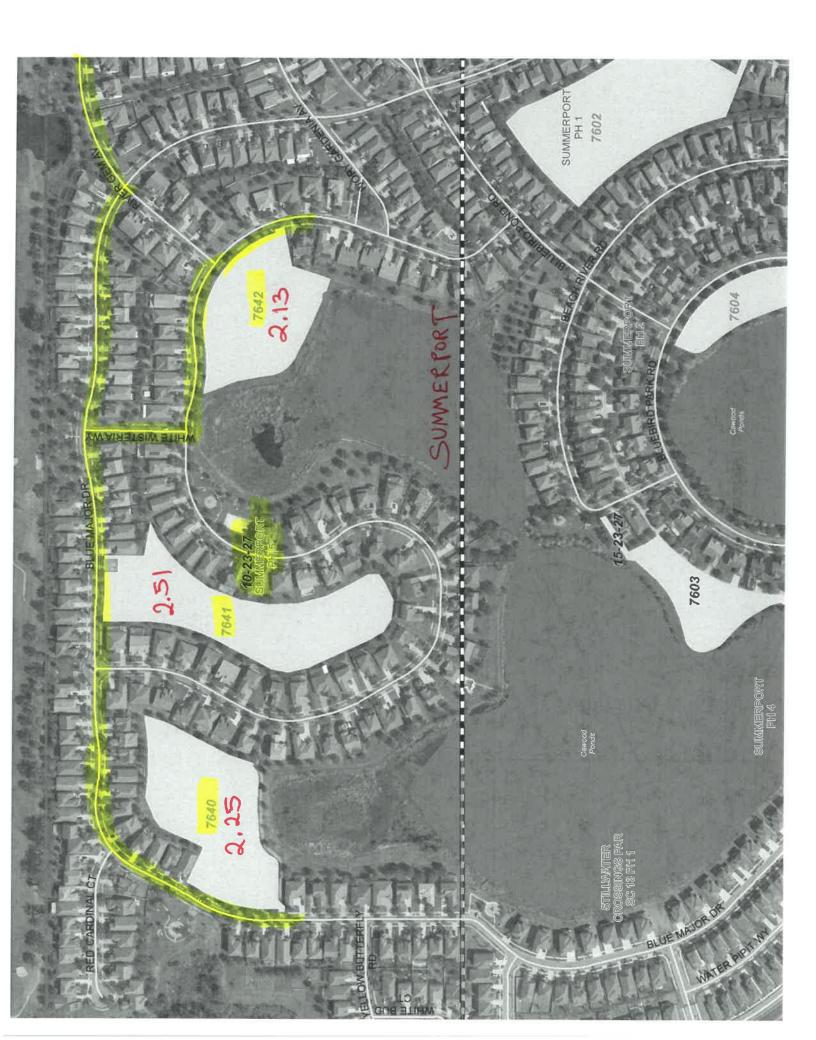


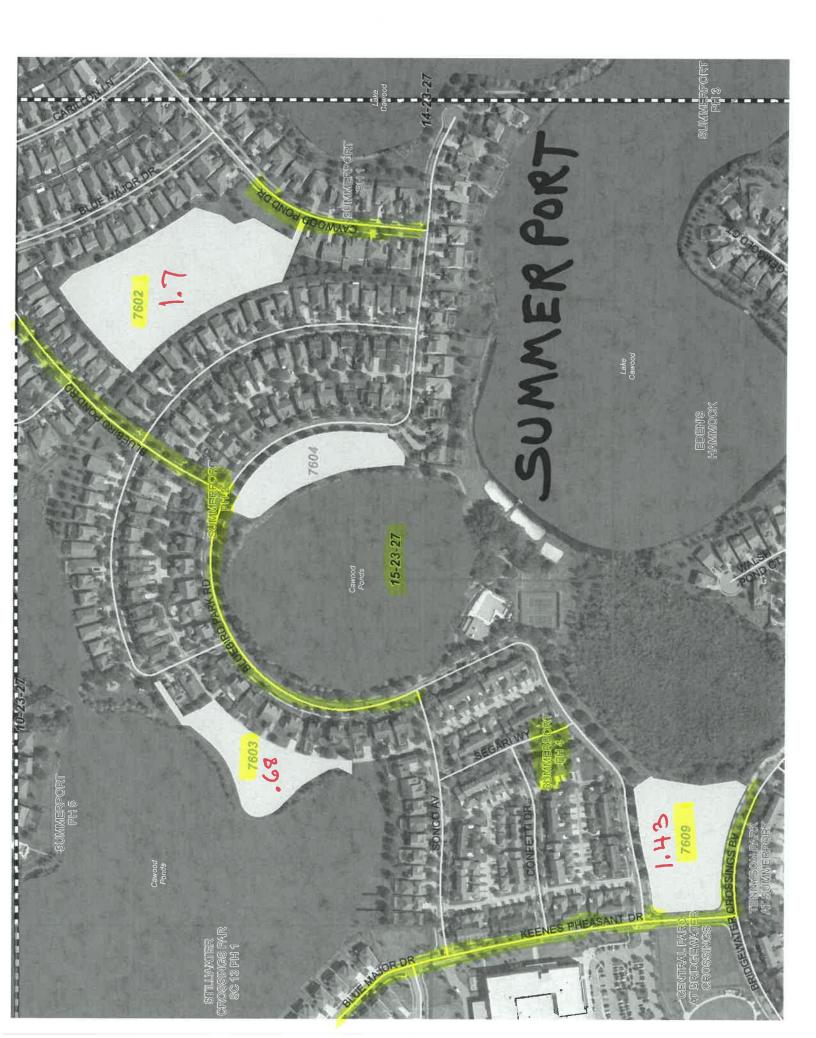




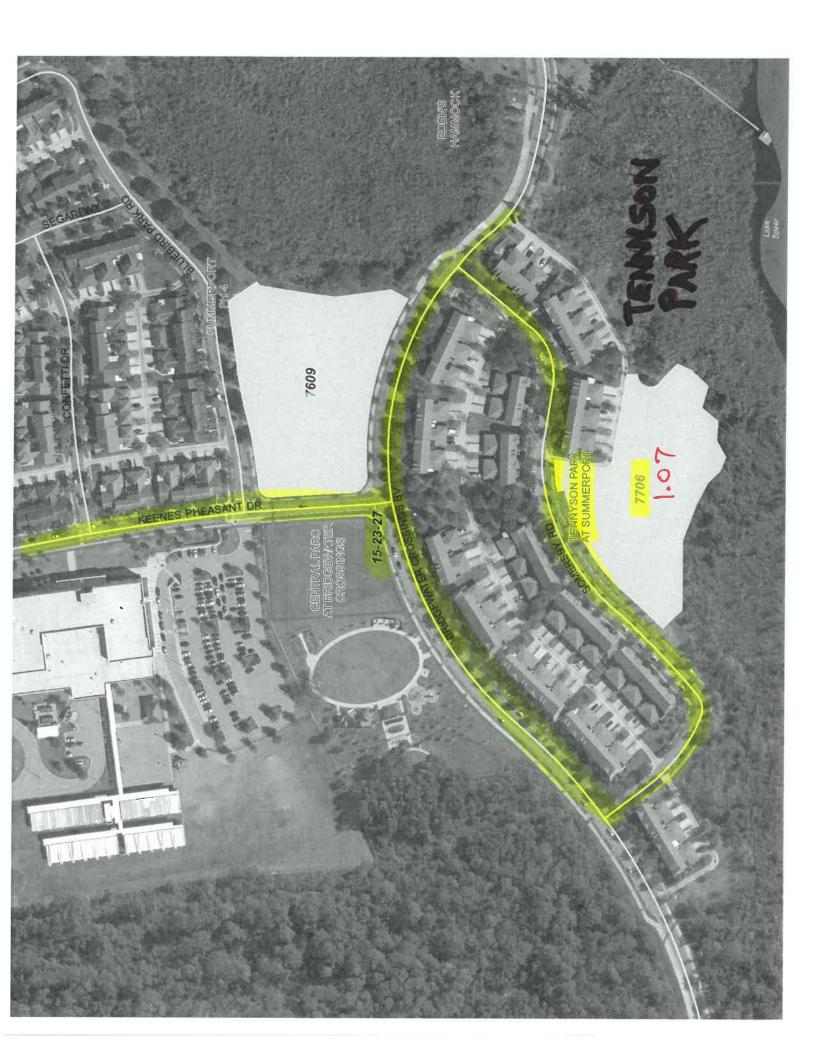


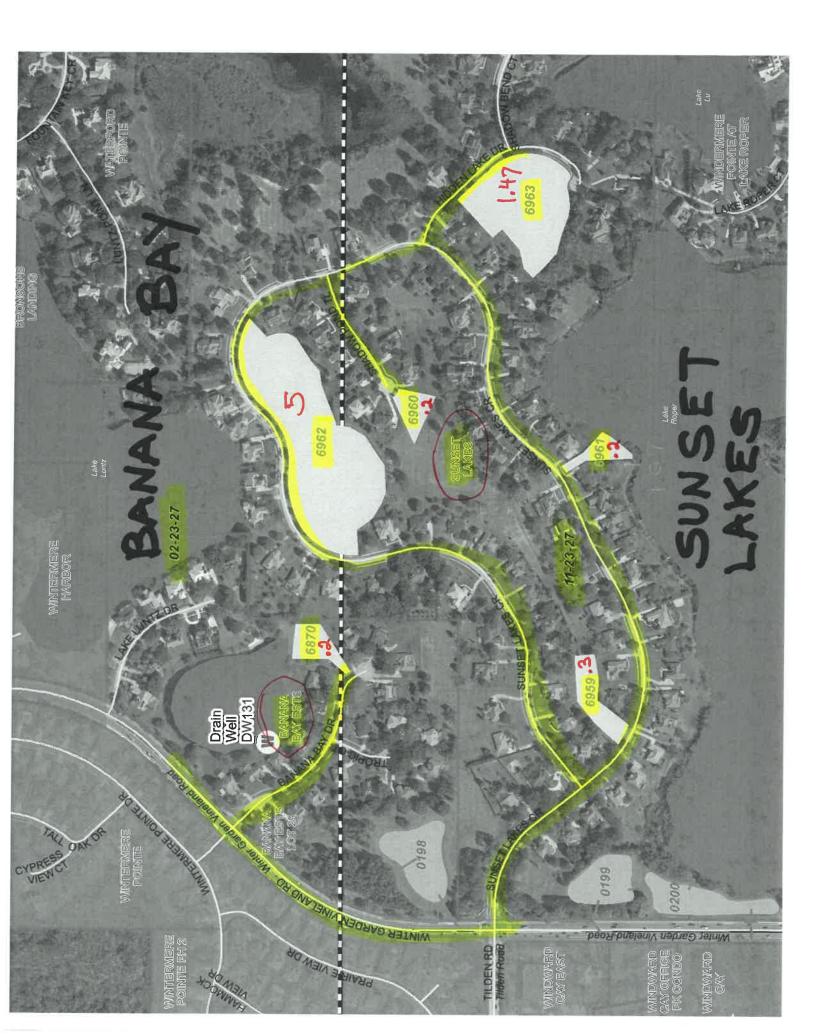


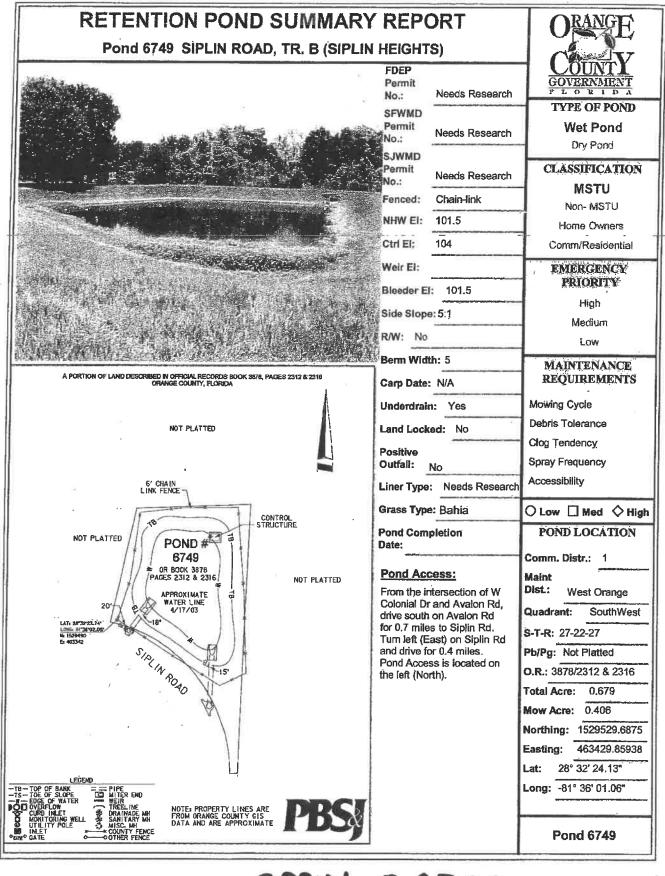












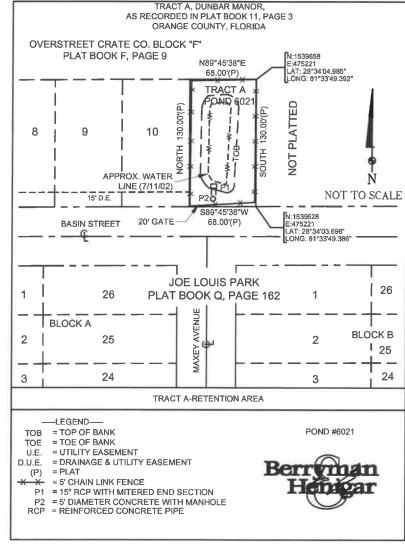
SPRAY 0.25 AC

Orange County Roads and Drainage Division



RETENTION POND SUMMARY REI Pond 6021 **DUNBAR MANOR, TRACT A**





EPORT	ORANGE
FDEP Permit No.:	COUNTY GOVERNMENT
SFWMD Permit No.:	TYPE OF POND
SJWMD Permit No.:	CLASSIFICATION
Fenced: CNTY	MSTU Non-MSTU
NHW EI:	Home Owners
Ctri El:	Comm/Residential
Weir El: 124.0	EMERGENCY PRIORITY
Bleeder El:	High Medium
Side Slope: 5:1	Low
R/W: Yes	MAINTENANCE REQUIREMENTS
Berm Width: 5'	Mowing Cycle
Carp: No	Debris Tolerance
Underdrain: No	Clogging Tendency
Land Locked: Yes	Spraying Frequency Accessibility
Positive Outfall: No	$\bigcirc Low \bigtriangleup Med \checkmark High$
Liner Type:	POND LOCATION
Grass Type: Bahia	Comm. Distr.: 1
Pond Completion Date:	Maint Dist.: <u>West Orange</u>
Pond Access:	Quadrant: <u>SW</u>
From the intersection of E.	S.T.R. : <u>13 - 22 - 27</u>
Plant Street (SR438) and West Crown Point Rd,	Pb/Pg: <u>11 / 03</u>
drive South on W. Crown Point Rd for 0.25 miles to	O.R.: None
Edgeway Dr. Turn Left (East) onto Edgeway Dr.	Total Area: <u>0.2 ac.</u>
and drive for 700' to Bethune Av. Turn Left (North) onto Bethune Av.	Mowing Area: <u>0.19 ac.</u>
and drive for 300' to Basin St. Turn Right (East) onto	Northing: <u>1,539,528</u>
Basin St. and drive 300' to the Pond on the Left	Easting: <u>475,221</u>
(North).	Latt: <u>28°34'03.698"</u>
	Long: <u>81°33'49.386"</u>

SPRAY OIAC

Orange County Roads and Drainage Division